3.10 Climatological risk: wildfires

Jesus San Miguel, Emilio Chuvieco, John Handmer, Andy Moffat, Cristina Montiel-Molina, Leif Sandahl, Domingos Viegas

3.10.1 Introduction – wildfires in the context of natural and man-made hazards

About 4 % of the global vegetated area is burnt every year by fires (Giglio et al., 2013; Hantson et al., 2015). Wildfires have significant impacts on humans and on the natural environment. They affect human lives and livelihoods (Finlay et al., 2012) and result in high social and economic costs, associated not only with the damages, but also with the prevention and suppression measures put in place every year (Birot, 2009). Fires cause large increases of atmospheric emissions and pollutants (Carvalho et al., 2011), cause soil erosion (González-Pérez et al., 2004), reduce the provision of goods and services by forests (Mavsar et al., 2013), and change land cover patterns and landscape ecosystem dynamics (Moreira et al., 2011;

San-Miguel-Ayanz et al., 2012).

Wildfires, which are often caused by humans, have a large impact on human assets and the natural environment, contributing to atmospheric pollution and reducing the provision of goods and services from forests and other ecosystems.

Wildfires are commonly considered natural phenomena for many ecosystems, as wildfire ignition and spread are greatly driven by vegetation and meteorological conditions. However, humans have used fire for land use management and hunting for at least the past 100 000 years (Bowman and Panton, 1993). Nowadays, human-caused wildfires have become a major hazard for the environment and human assets globally. An analysis of fire causality in Europe shows that more than 95 % of the fires in this region are caused by negligence or arson (Ganteaume et al., 2013). Likewise, an analysis of fire causality worldwide shows that most wildfires are caused by humans (Krawchuck and Moritz, 2011).

However, although wildfires are most often initiated by human actions, their intensity and their effects are mainly driven by fuel condition and availability, vegetation structure (Gonzalez-Olabarria and Pukkalaet, 2011) and prevalent meteorological and topographic conditions. In the context of this subchapter, wildfires are considered a natural hazard, regardless of their ignition source.

> 3.10.2 Wildfires – definitions

Definitions of wildfire vary according to the scientific or operational context in which the issue is discussed. Until recently, in Europe, the most commonly used term to define and discuss wildfires that are not the result of a controlled human activity (these would usually be called 'prescribed fires') was 'forest fire'.

This chapter uses the term 'wildfire', as it is more general than the term 'forest fire' and includes fires that affect other vegetation types such as grasslands, shrublands and other non-forest land covers.

A forest fire, according to EU regulations (EC, 2003) is a fire that starts in any land cover and spreads to affect forest areas, these being forests as defined by the FAO (1998). However, the term 'wildfire' is more general than that of forest fire and includes fires that affect other vegetation types different from forests. This term is thus more applicable to fires that affect grasslands, shrublands and other non-forest land covers.

3.10.3 Wildfire risk

3.10.3.1 Definition

The definition of risk used by the IPCC's special report Managing the

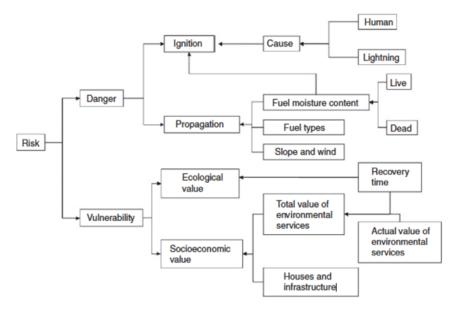
risks of extreme events and disasters to advance climate change adaptation (2012) is that risk is a function of hazard, exposure and vulnerability. This subchapter uses these terms as key components of the wildfire risk. In other fields, such as the prediction of droughts or earthquakes, risk is often considered as the conjunction of two factors, namely the hazard, or potential threat to humans and their welfare, and the vulnerability, or exposure and susceptibility to losses.

Traditionally, wildfire risk has been assessed at national or local scales using individual data sources and methodologies. This has led to local or national indices that are not comparable either across Europe or worldwide. In addition, there are differences of opinion over the definition of fire risk. According to the FAO's terminology (FAO, 1986), forest fire risk is 'the chance of a fire starting as determined by the presence and activity of any causative agent'. The Vocabulary of Forest Fire Terms compiled by the DELFI forum (1999) supports this definition, stating that fire risk is 'the probability of fire initiation'. Other approaches consider wildfire risk as 'the potential number of ignition sources' (Hardy, 2005). It should be noted that fire ignition is not the same as fire initiation, since not every ignition outbreak develops into a fire.

Other authors suggest wildfire risk to be the probability of wildfire occurring at a specified location, and under specific circumstances, together with its expected effects (San-Miguel-Ayanz et al., 2003). Wildfire risk has also been defined as 'the probability of a fire to happen and its conse-

FIGURE 3.47

Proposed framework for an integrated fire risk assessment system Source: adapted from Chuvieco et al. (2010)



quences' (San-Miguel-Ayanz, 2002), following the general UNISDR terminology of risk (UNISDR, 2009), while other definitions consider that fire risk is 'the union of two components: fire hazard and fire ignition'. In this case, the overall risk depends on the fuel and its susceptibility to burning (i.e. hazard), and on the presence of external causes (both anthropogenic and natural) leading to fire ignition and spread.

> Wildfire risk is derived from the combination of fire hazard and fire vulnerability, namely hazards related to the presence of fuels and ignition sources, and vulnerability related to the assets at risk.

The international standard on risk management, ISO 31000, defines risk as the 'effect of uncertainty on objectives'. For this definition of risk, there needs to be a clear objective, for example, avoiding significant human impacts from wildfires. Recent studies at the local and global levels describe wildfire risk as being derived from the interaction of two components, fire danger and vulnerability. In this case, fire danger is equivalent to fire hazard (see Figure 3.47).

3.10.3.2 Components

Considering the most recent defini-

tion above, fire hazard can be defined as the combination of the presence of ignition sources, fuel availability and conditions for fire ignition and spread (fire behaviour) (Oliveira et al., 2014). It thus refers to the conditions under which an ignition can result in a wildfire, as a result of the availability of fuels and their condition, and the prevalent meteorological conditions. Vulnerability refers to the susceptibility of suffering damage. This term is often associated with exposure, as vulnerability exists if a series of assets (such as lives or property) are exposed to damage by wildfires (Galiana-Martín and Karlsson, 2012). This approach is consistent with the ISO 31000 standard.

3.10.4 Existing knowledge and the issue of scale in fire risk assessment

Wildfires are a recurrent phenomenon, and their importance in the earth system is widely recognised (Dwyer et al., 1999; Bowman et al., 2009; Flannigan et al., 2009; Scott et al., 2016). Wildfires affect many regions in the world and their impacts are evident in natural systems and human society.

Owing to the many factors that affect fire risk, the issue of scale is highly relevant in the assessment and management of risk. At local to national scales, the assessment of wildfire risk is accompanied by mitigation measures aimed at reducing fire risk by increasing prevention and preparedness. At the supranational and global scales, assessment aims to reduce the negative impacts of wildfire by establishing international guidelines and agreements for best practice among the wildfire management organisations. Organisations such as UNISDR seek to establish common nomenclatures and methods for the assessment of risks. At the European level, an initiative to compile information on National Risk Assessment good practice is currently ongoing. An analysis of the resulting data will provide guidelines on good practices for the assessment of wildfire risk in Europe and, probably, at the global scale.

Although there is a vast knowledge of wildfire risk-related issues, information varies according to the scale at which risk is assessed, varying notably from local to regional or global scales.

Therefore, the involvement of so many organisations in fire management, from national to local level, means that clear definitions of authority, functions, tasks and responsibilities, together with an effective coordination of their inputs is essential. The influence of the multilevel governance structure is a key issue in wildfire management (Aguilar and Montiel, 2011).

3.10.5 Wildfire information systems: regional, national, global

Often, fire management is the responsibility of local to regional agencies within a country, although these operations are commonly supported by national governments. In developed countries, the increase in the number of human-caused fires and the large economic losses caused by them have triggered forest fire prevention and, in particular, firefighting programmes.

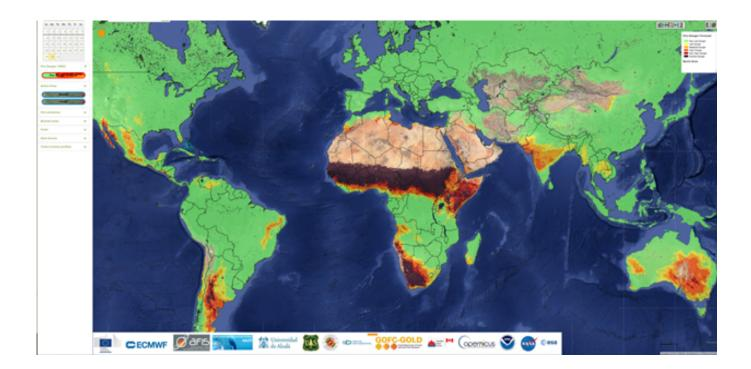
A range of infrastructural compo-

nents including hard infrastructure (e.g. control centres), plus education and awareness raising (strategic as well as tactical or responsive) are part of permanent programmes. Moreover, expenditure in firefighting equipment and operations has escalated in recent decades, especially with the increasing use of aerial firefighting.

As technology has evolved in the last decade, modern methods for the analysis of fire risk components and the evaluation of fire effects have found their place in national, regional and global organisations. Accordingly, wildfire information systems often include modules for the dynamic evaluation of fire danger and the frequent update of fire risk components such as fuel distribution, structure and moisture content. Satellite technology and Geographic Information Systems permit the integration of spatial layers of information to analyse spatial patterns of fire occurrence and to derive fire risk at different scales. National fire information systems to assess and quantify fire risk exist in nearly all European countries, although they differ in approach. Regional initiatives of wildfire information systems are the European Commission's European Forest Fire Information System (EF-FIS) and the recent Group on Earth Observations (GEO) initiative to establish a Global Wildfire Information System (GWIS) (see Figure 3.48).

FIGURE 3.48

Global Wildfire Information System (GWIS) initiative of the GEO and Copernicus programmes Source: GWIS (2017)



Both initiatives are currently under the umbrella of the EU Copernicus Regulation. These systems benefit from other initiatives aimed at deriving relevant information, such as the Climate Change Initiative of the European Space Agency (ESA).

3.10.6 Wildfire management: prevention, preparedness, impact assessment, restoration

The wildfire policies adopted by most European countries over the last century have been based on fire exclusion regardless of their specific context. Nowadays, this approach is widely recognised as being neither ecologically desirable nor economically feasible. Total fire exclusion policies have significant consequences for the magnitude and frequency of wildfires, through an increase of fuel accumulation, the loss of resilience to fire and the alteration of fire regimes. New approaches to wildfire defence are required to improve the strategies of prevention and suppression (Montiel and San-Miguel, 2009). A further step is given by the concept of integrated fire management (Sande Silva et al., 2010). It involves the consideration of the various aspects of fire in suppression and prevention as well as the use of fire as a tool for management practices.

An integrated system for wildfire management must consider the different phases of the fire cycle. According to the definition of fire risk in the sections above, wildfire management requires the monitoring of all the factors that affect fire ignition, spread and impact. It also requires action to prevent and mitigate fire impacts. Fire prevention must target the reduction of fire ignitions as well as the management of fuels, as these are the only factors affecting fire propagation upon which we can act. Whenever the fire exclusion policy is predominant, this fuel management is commonly restricted to reducing fuel spatial continuity, by fuel breaks, or fuel amount using grazing or mechanical means. Those fuel reduction operations can be eventually used for the generation of biomass energy. In many regions, the result of the fire exclusion policy is often the continuous accumulation of fuel, which, when ignited, can result in uncontrollable wildfires (San-Miguel-Ayanz et al., 2013; Viegas et al., 2009). However, prescribed burning is not widely accepted in many countries, particularly because of potential accidents and negative public perception. Policy conflict between different government departments occurs in other areas, for example in the conversion of land for certain forms of wildlife habitat such as heathland, and housing development on land surrounded by vegetation at significant risk of ignition. It is important that these conflicts are worked through and resolved.

Since most fires are caused by humans, fire prevention activities require measures to prevent these ignitions, which can be the result of negligent behaviour or criminal actions. This implies the implementation of education programmes in rural areas where the fires take place. In many places, it is necessary for these to be dynamic and recurrent. Fire is a common tool in agricultural management and the elimination of these practices can be difficult to achieve without significant trade-offs. In some countries, government strategies tend to focus on cooperation with rural populations in the safe implementation of prescribed fires (Montiel and Kraus, 2010). In other countries, fire is still used as the main tool to convert forested areas to agricultural or pasture land. Regarding criminal actions in relation to the widespread deliberate burning to clear rain forest, for example in Indonesia and Brazil, strategies for cooperation with the local population and legal actions must be put in place.

Wildfire management comprises the totality of the fire cycle, before the events in the prevention and preparedness phases and the post-fire assessments that lead to the implementation of restoration measures.

Preparedness refers specifically to activities in the period immediately before fire initiation, notably at times of the year when fire hazard is greatest. Modern technologies for the assessment of vegetation dynamics and meteorological weather prediction systems allow forecasting of fire danger conditions, resulting in enhanced preparation for firefighting. The use of remote sensing techniques has become common among forestry and civil protection organisations. Remote sensing permits the near-realtime assessment of fire spread, which can be used in decision-making for the deployment of firefighting crews and equipment during large wildfire events. Remote sensed information is also used to assess fire effects at a very low cost, which complements necessary field campaigns for the in situ assessment of damage and the planning of restoration measures.

3.10.7 Other hazards such as windstorms and pests and their relationship to wildfire risk

Other natural hazards that worsen the conditions for wildfire management often result in an increase in the levels of fire risk.

Prolonged droughts (see Chapter 3.9) and heatwaves (see Chapter 3.8) dry out fuels and help to create the conditions for uncontrollable wildfires (Gower et al., 2015). Examples of these are the fires that occurred in 2003 in Portugal and southern France, and in 2007 in Greece. Windstorms can result in the sudden accumulation of large amounts of fuel, which are often difficult to manage or extract. Furthermore, the difficult arrangement of fuels on the ground hinders the effective implementation of fire prevention measures and hampers firefighting operations. Examples of these situations occurred in the areas affected by Storm Gudrum in Denmark and Sweden (2004), which resulted in the world's largest stockpile of wood (de Rigo et al., 2016), and Storm Klaus (2012) in France.

In Europe, heavy attacks by insects and phytopathogens can have major impacts on forests, resulting in reduced forest health and, sometimes, widespread tree death (FOREST EU-ROPE, 2015). Standing dead timber poses an increased risk of wildfire. The loss of economic value may induce lack of fuel management and increase the fire risk. The accumulation of dead and fallen woody fuel following windstorms (see Chapter 3.7) also makes these forest areas more prone to attacks by insect pests and further increases their vulnerability to wildfire.

Other hazards, such as pest outbreaks or windstorms, may increase wildfire risk and hamper wildfire prevention measures.

However, wildfires can also influence other hazards. They are particularly shaping the flood scenarios in the fragile Mediterranean-type ecosystems, where the peak flood and the suspended material load of water streams increase significantly in postfire conditions, inducing soil erosion, floods and landslides.

3.10.8 Harmful effects of wildfires on human population and health

The effects of wildfires include damage to land cover, which encompasses the loss or degradation of natural values and the decrease or failure of provision of ecosystem services in the affected areas, which can be temporary or permanent. These include, among other things, soil protection, water purification, recreation, tourism, etc.

In addition, wildfires emit large volumes of gases that affect the human populations in the areas affected by them. Wildfire emissions contribute considerably to the total global atmospheric carbon emissions and are a concern from local to global scales. At the global scale, assessment of emissions is compiled in the Global Fire Emissions Database - GFED (Randerson et al., 2015).

In addition to economic and environmental damage, wildfires pose a serious threat to human populations, producing negative effects on human health and increasing death tolls.

At the local scale, wildfire emissions can have harmful effects on the local population (Finlay et al., 2012; Bowman and Johnston, 2005). The effects of atmospheric pollution by wildfires include the aggravation of respiratory problems in the population and can result in the deaths of more susceptible individuals. Serious problems to human health were recorded in many critical fires during the last decade; possibly the most noted events were those in Indonesia and Russia in 2010 and Indonesia in 2015. The Indonesian fire event in 1997 resulted in an estimated 45 000 km² of forest and land being burnt on the islands of Sumatra and Kalimantan, releasing between 0.81 and 2.57 Gt of carbon to the atmosphere, equivalent to 13-40 % of the mean annual global carbon emissions from fossil fuels. As a result of this fire, an estimated 20 million people in Indonesia suffered from respiratory problems, with 19 800-48 100 premature mortalities (IFFN, 2000). Russia reported a death toll of about 700 people daily in connection with the smoke problems caused by peat fires in the Moscow region in 2010 (The Guardian, 2010). Less well known is the significant psychological effect that some people can experience after close contact with wildfire (Eisenman et al., 2015).

3.10.9 Contextual factors affecting wildfire risk

3.10.9.1 Climate change

Currently, an average of 400 million ha of natural areas are burnt annually at the global level (FAO, 2015: 245). Many organisations, including the IPCC (2014) contribute to the assessment of the relationship between climate change and fire occurrence, supporting wildfire prevention in the context of global change. A number of researchers have highlighted the potential changes in fire climate regimes in different parts of the world, which may result in increased fire risk and exacerbation of the effects of wildfires, especially in the Boreal and Mediterranean climatic regions (Barbero et al., 2015). Climate studies in Sweden show that more fires, especially in south-east Sweden, with a fire season that is about two times longer than the current fire season, is expected, with attendant climate change scenarios (Sandahl, 2016).

The effect of climate change in the United States (Westerling et al., 2006) has already led to an increase in largefire activity in the western United States, with longer wildfire duration and longer wildfire seasons. Likewise, climate change is associated with an increased fire danger and consequent larger burnt areas in the EU Mediterranean region by the end of the century (Amatulli et al., 2013; Khabarov, et al., 2014). The increase in fire activity and burnt areas will consequently lead to an increase in fire emissions in Europe and globally (Jolly et al., 2015). The economic impact of climate change, including the effects of wildfires, has recently been assessed in the context of the Peseta II project of the JRC (Ciscar et al., 2013).

3.10.9.2 Socio-spatial factors of wildfires: population, land cover and land use change, and landscape dynamics

Socio-spatial factors have a major role in the management of wildfire risk.

As noted in the literature, there is a proven relationship between ignitions and human populations (Bowman et al., 2011). Furthermore, the increase in the intensity of wildfires results every year in a number of human casualties and large economic losses due to the destruction of human assets (San-Miguel-Ayanz et al., 2013; Viegas, et al., 2009; EM-DAT, 2009). The expansion of the so-called Wildland Urban Interface (WUI) leads to an increase in wildfire risk and to the much more difficult management of wildfires. Often, fire-fighting crews must protect human assets and disregard the fighting of wildfires, limiting their intervention to the protection of human lives and properties.

Wildfire risk is affected by contextual factors. The main factors are climate change and sociospatial factors such as population, land cover and land use change, and landscape dynamics.

The changes in land cover and land use patterns due to the movement of population from rural areas to urban centres in many parts of the world, and the consequent decline in fuel management in these areas, leads to an increase in fire risk and higher intensity of wildfires (San-Miguel-Ayanz et al., 2012).

Wildfires are a complex socio-spatial

issue. However, both systemic components - space and society - have usually been dealt with separately. The spatial patterns of wildfires have been analysed at the regional scale, using the available data and employing methods of comparative analysis for producing an overview of fire occurrence in Europe (Chas-Amil et al., 2015; Montiel and Herrero, 2010; Salis et al., 2014). Interesting literature on the spatial distribution of fire occurrence has also been developed at the municipal level (Fernandes, 2016; Martínez-Fernández et al., 2013). The social aspects, which are basically related to community-based fire management and community wildfire relations beyond wildland fire causes and wildland fire defence organisation, are less well known.


The temporal patterns and the evo-

lution of the spatial patterns through history have also been less studied, owing to data limitations. The temporal dimension of wildland fires has been mainly explored in the short term, considering the different periods of the existing statistical series, although some studies have analysed fire history on the basis of lake charcoal deposits from the last 12 000 years (Whitlock and Larsen, 2012). The interactions between environment factors, the social context and the fire regime over the long term, as well as changing fire behaviour spatial patterns, resulting in the creation of new territories at risk, are still largely unknown. Furthermore, it is essential to take into account the territorial contextual factors (land cover and land use, meteorological factors, land tenure, cultural and organisational aspects, public policies) that interact and influence fire occurrence to better understand wildland fire causes (Beilin and Reid, 2015; Montiel and Galiana-Martín, 2016).

The interactive evolution of spatial and human issues is defining different land-type fire scenarios at various scales. The concept of fire scenario (Montiel and Galiana-Martín, 2016) has provided an important conceptual foundation by which to understand connections between landscape patterns and dynamics and fire behaviour (propagation patterns). The use of fire scenarios is thus useful to establish fire-design management strategies at the landscape level (Costa et al., 2011; Moreira et al., 2011) that increase social and ecological resilience and reduce territorial vulnerability to fire risk. Figure 3.49 shows a fire-resilient Mediterranean landscape in Sierra de Gata (Spain), in which diversified land management and fuel discontinuity prevent high-intensity wildfires.

FIGURE 3.49

Wildfire- resilient Mediterranean landscape in Sierra de Gata, Spain. Source: photo courtesy of C. Montiel



3.10.10 Innovation for better understanding and wildfire management

Innovation in wildfire management comes from two main sources: (1) operational experience, in a lessons learning process, and (2) scientific research. Such knowledge and innovations are incorporated in the management activities through, for example, the advancement in methods to quantify and map fire risk components and the incorporation of human factors in the management of wildfires through education campaigns, rural programmes and a better consciousness of human society on the impacts of wildfires. However, there remains a lack of agreement with national and regional fire administrations on the implementation of a common wildfire risk assessment at the European or global levels.

Relevant progress has been made in the implementation of common methodologies to assess fire danger at the European level in the context of EFFIS. At the global level, there are initiatives to promote the production of information that forms the basis of wildfire risk assessment (GWIS, FIREGLOBE, 2008), such as global fuel maps (Pettinari and Chuvieco, 2016), global fire ignition sources datasets, global fire vulnerability (Chuvieco et al., 2014), as well as global burnt area maps (Chuvieco et al., 2016). In addition, global data on fire ignitions and burnt areas are provided by the National Aeronautics and Space Administration FIRMS activity and fed into regional and global systems (e.g. AFIS, INPE, GWIS).

Innovation in wildfire management involves the adoption of new technologies for the assessment of wildfire risk and the incorporation of the human component in the implementation of prevention measures.

Some of the areas in which innova-

tion can be further developed are as follows:

- Increased use of fire spread models, coupled with portable, handheld devices to make decisions on site during firefighting (SCION, 2009).
- Increased use of digital technologies and social media to reach relevant stakeholders and lay communities at times of heightened fire risk; use of these platforms to get early warnings of wildfire outbreaks (two-way knowledge exchange).
- Increased synergy between different agencies and departments with responsibility for disaster management. Economies of scale and greater effectiveness in bringing relevant parties/actors together when it matters. This is important for countries such as the United Kingdom, where the risk of storm and flood damage is currently much greater than the risk of wildfires. Working together is likely to engender a better understanding of the impending wildfire problems that climate change is already bringing about — a significant form of preparedness.
- A better integration of the four 'R's (risk reduction, readiness, response, recovery) with shared responsibilities between land managers/owners and the civil contingency community.
- A better understanding that prevention is better than cure (e.g. Firewise (NFPA, 2016)), especially in times of recession when government agencies are being cut back. Hence, land managers are being brought into the risk management process via wildfire fora, projects and other forms of com-

munication. Government financial incentives for forest management (grants) are also manipulated to ensure that applicants understand the need to embrace wildfire risk-reduction policy and practice (GOV. UK, n.d.).

- Increased rooting of government policy in a risk-based framework (HM Tresaury, 2013), driven by climate change and other national risks (e.g. in a National Risk Register (Cabinet Office, 2015)). Better understanding that poor handling of a disaster can be politically damaging in a digital environment when blame can be ascribed with some confidence (Gasper and Reeves, 2011).
- Increased use of the ecosystem framework (e.g. Millennium Ecosystem Assessment - MEA, Mapping and Assessment of Ecosystems and their Services - MAES) to contextualise ecosystems, their goods and services and their values (e.g. via Natural Capital Accounting (BISE, n.d.)), and thus the potential loss from wildfire; e.g. the ecosystem approach has been used to evaluate potential loss from wildfire in a study in the United Kingdom (KWFW, 2014).
- Disaster Management degree (BSc, MSc) courses will help to embed risk analysis in the mainstream.

3.10.11 Research gap

Although innovation provides a better assessment of fire risk components, and research demonstrates the applicability of research methods in pilot projects, there is still a lack of proofof-concept at an operational level. Few of the research advances in projects are adopted or implemented by regional or national administrations. This is often due to the complexity in the use of new tools and the inertia of these administrations to change the use of long-established methods, which are well known by staff.

Basic research on the social aspects of wildland fire is very limited. The existing literature is mainly applied research, in particular case-studies of certain aspects of the social dimensions of wildland fires (wildfire human causes and influencing factors; fire laws/policies/regulations; fire management; socioeconomic impacts of wildfire risk; social awareness/vulnerability/resilience to wildfire risk, etc.).

> Although progress has been made in the assessment of fire risk components, there is still a need for research on, inter alia, fire risk and behaviour models as well as policy, social and economic aspects.

In general, these scientific publications are analytical descriptions used to assess a specific issue of wildland fire factors or impacts at the local or regional level, instead of the community one which is closer to the social approach because this is the scale at which people organise and interact.

Research is needed in both technical and social spheres. It is easy to predict that developments in wildfire risk management will follow the increase in sophistication and use of digital technologies. These largely support the readiness, response and recovery phases in disaster management. However, it is less easy to be sure that reduction via a decrease in ignition events can take place without significant changes in human behaviour for which social research will be valuable.

The following are a few areas of research that could be prioritised (not in order of importance):

- Refinement of risk models (continual process), based on developments in fire science and better parameterisation, for example based on increased knowledge of vegetation, its phenology and flammability. This will be achieved through basic experimental research, monitoring and modelling.
- Modelling of wildfire risk in the context of predicted land-use change, which is affected by a range of social, economic and environmental (e.g. climate change) drivers. Foresight analysis is very important.
- Gaining a better understanding of wildfire behaviour to support fire prevention and fire suppression activities and to improve fire safety. The development of more advanced fire suppression methods to cope with very high-intensity fires that are becoming more common.
- Economic analysis of wildfire consequences, including all elements of risk management (reduction, readiness, response, recovery) at a regional or national scale in order

to evaluate cost-effectiveness of investment in each of these elements. This must include the value of loss of the full range of ecosystem goods and services.

- Land use/cover analysis (both current and future projections) that would better characterise the impacts of landscape structure in fire propagation.
- Policy analysis to understand at national/international levels how wildfire policy can work synergistically with existing agricultural, forestry, urban and habitats/biodiversity policies instead of conflicting with them. Use of ecosystems frameworks to explore trade-offs and provide possible ways forward.
- Social research to understand the perceptions of wildfire risk in the different land management sectors and the constraints to adopting a more realistic approach to it. In other words, why do we still experience so much negligent behaviour? Research to find ways to overcome such obstacles should be undertaken.
- More social research to understand why people commit intentional fires, and how to reduce these motivations and to have a larger involvement of the population in the fire prevention and risk-reduction activities. A better understanding of the interactions between physical and human factors affecting fire ignition is needed.

3.10.12 Partnerships and networks, international collaboration in wildfire management

International collaboration in wildfire management exists in different fora. There are networks that have collaborated to establish common wildfire management practices among countries. For instance, the Voluntary Guidelines: Principles and Strategic Actions of the FAO provide a series of recommended practices for wildfire management (FAO, 2006). These have been adopted by many countries, including most EU Member States.

There are bilateral agreements among many EU Member States for fire prevention and, in particular, for firefighting. In addition, at the European level a general agreement for collaboration exist between countries to share firefighting resources during fire campaigns. This agreement is established under the so-called Union Civil Protection Mechanism (UCPM) and is coordinated by the European Commission's ERCC.

At the global level, one of the most long-lasting initiatives aimed at building and retrieving information on wildfires is that of the Global Observation of Forest and Land Cover Dynamics (GOFC-GOLD) Fire Implementation Team. This brings together researchers and regional networks to generate and analyse information on wildfires at different spatial scales, as well as to develop new methods for wildfire monitoring, management and policy decision-making. The synergies between this network and the GEO Global Initiative on establishing a GWIS may result in improved access to wildfire management information globally.

Regarding community-based cooperation, organised groups of local stakeholders are emerging, especially in Mediterranean countries. These groups contribute to fire management as a result of instrumental motivation, or self-interest (Aguilar and Montiel, 2011).

3.10.13 Conclusions and key messages

There is a vast amount of information on wildfires at local, regional and global scales. However, problems remain at different scales in terms of harmonising or standardising practices for the assessment and management of wildfire risk.

Resilience theory is providing a suitable framework by which to explain abrupt changes in socioecological systems. The importance of community participation and building social capital through collective learning and governance mechanisms has been highlighted as a required basis for building disaster resilience (Aldunce et al., 2015; Aldunce et al., 2016; Montiel and Kraus, 2010; O'Brien et al., 2010). Another relevant contribution of the resilience theory to fire risk mitigation is the capacity to anticipate, prepare and plan (Aldunce et al., 2015), which is one of the theoretical foundations

of the concept of fire scenarios. In fact, understanding the role of fire on the landscape and the influence of landscape on fire regime is crucial for the resilience of territories to wildfire risk.

Cognitive hierarchy theory is also a strong theoretical foundation of social learning processes that may enable a reduction in ecological and social vulnerability to wildfire, particularly at the WUI (Galiana-Martín and Karlsson, 2012; O'Brien et al., 2010). Nowadays, one of the most important factors that affect wildfire impacts (and adds risk to humans) is the expansion of the WUI. Considering that the developments in fire policy, in terms of environmental politics, depend on the social construction of fire problems (Hajer, 2000), the social perception of fire risk and fire culture are crucial components by which to understand and enhance support for specific management strategies (Czaja and Cottrell, 2014). This is one of the bases of social prevention programmes for reducing unwanted ignitions, including the promotion of good practices of fire use (Montiel and Kraus, 2010).

The following recommendations would help to enhance fire risk management from local to global scales in relation to three aspects, namely partnership, knowledge and innovation.

Partnership

Engaging the wildfire community with other involved groups in other areas of disaster management or emergency response in order to build on synergies and best practice methodologies. Engage the lay public and land management sectors, as a unified and non-contradictory 'voice' is vital confusion always leads to disinterest and failure of communication.

The exchange of research outputs, models, best practice and experience between countries should be encouraged through the continuation of existing international forums and other mechanisms (e.g. Marie Curie and Erasmus programmes in the EU); this is especially important for countries with less experience of wildfires to learn from those with more experience, particularly in the context of climate change.

Wildfire governance schemes are urgently needed in order to obtain consensus between the different stakeholders to create collective willingness and favour the effectiveness of wildfire management systems. It is important to identify the institutions/administrations that are relevant for the implementation of actions related to wildfire risk assessment/mitigation.

Cooperation between the competent authorities and rural communities for wildfire preparedness and damage mitigation should be enhanced through organisation assistance, equipment supply and training sessions for locals. Good governance in wildland fire management requires the conscious regulation of fire use practices and the establishment of an action protocol to arrange cooperation for pre-extinction measures and emergency responses between the different stakeholders.

The wildfire community should en-

gage with world-changing agencies such as the IPCC to ensure that its voice is heard, and that planning for the future takes wildfire risk fully into account. It may be that there are currently too many competing international wildfire bodies, which need to find ways of integrating together as individually they are too small. The IPCC is an example of what can be achieved using a good platform.

Knowledge

Harmonisation or standardisation of practices for the assessment and management of wildfire risk across Europe or at global scale has merit. However, it is more important to reach a common scientific understanding and to facilitate individual countries to deploy such knowledge/ wisdom in the best way for the particular needs of the country.

It is necessary to identify if harmonisation is possible for all European countries, or if this would be appropriate only for countries with similar climatic conditions. The same approach should be considered worldwide.

When dealing with harmonisation/ standardisation, it is important to identify what needs to be harmonised. This is possible for example for the definition of wildfire and wildfire risk, information systems, actions to take for wildfire management, capacitation of resources, education and information messages during fire campaigns.

Social education and prevention programmes, which aim to increase knowledge of wildfires and to reduce unwanted ignitions, are essential where fire is a traditional land use and resource management tool.

Innovation

Technical research is important but, using current knowledge to the fullest effect, effort must be put into engagement with politicians and senior decision-makers in order to ensure that wildfire management is given strategic support and is resourced appropriately.

Integrated fire management is an innovative concept to reduce damage and maximise the benefits of fire. It includes a combination of prevention and suppression strategies and techniques that integrate the use of technical fire and regulate traditional burning.

Fire scenarios are a new tool for integrating fire management and land use planning to reduce the vulnerability of territories and societies to wildfires. The concept of a fire scenario is useful when confronted with the need to coexist with fire but this requires an understanding of societal discourses and risk constructs at the landscape scale. This innovative approach to fire management provides arguments for adapting land use and forestry practices to the changing fire hazard.

REFERENCES CHAPTER 3 - SECTION III

3.7 Meteorological risk: extratropical storms, tropical cyclones

AIR Worldwide, 2015. Preparing for Europe's Winter Storm Season with a Look Back at Niklas and Kyrill. http://www.air-worldwide. com/Publications/AIR-Currents/2015/Preparing-for-Europe-s-Winter-Storm-Season-with-a-Look-Back-at-Niklas-and-Kyrill/, [accessed 11 April, 2017].

- Antonescu, B., Schultz, D.M., Lomas, F., Kühne, T., 2016. Tornadoes in Europe: Synthesis of the observational datasets. Monthly Weather Review.
- Bauer, P., Thorpe, A., Brunet, G., 2015. The quiet revolution of numerical weather prediction. Nature 525(7567), 47-55.

BBC News online, 2014. Germany storms: Six dead in North Rhine-Westphalia. http://www.bbc.co.uk/news/world-europe-27776189, [accessed 11 April, 2017].

Bouttier, F., Vié, B., Nuissier, O., Raynaud, L., 2012. Impact of stochastic physics in a convection-permitting ensemble. Monthly Weather Review 140 (11), 3706-3721.

Brotzge, J., Donner, W., 2013. The tornado warning process: A review of current research, challenges, and opportunities. Bulletin of the American Meteorological Society 94(11), 1715-1733.

- Browning, K.A., 2004. The sting at the end of the tail: damaging winds associated with extratropical cyclones. Quarterly Journal of the Royal Meteorological Society 130, 375-399.
- Cavicchia, L., von Storch, H., Gualdi, S. 2014. Mediterranean tropical-like cyclones in present and future climate. Journal of Climate, 27 (19), 7493-7501.
- Changnon, S.A., Changnon, D., Hilberg, S.D., 2009. Hailstorms across the nation: An Atlas about Hail and Its Damages. ISWS Contract Report 2009-12.
- Christian, H.J., Blakeslee, R.J., Boccippio, D.J., Boeck, W.L., Buechler, D.E., Driscoll, K.T., Goodman, S.J., Hall, J.M., Koshak, W.J., Mach, D.M., Stewart, M.F., 2003. Global frequency and distribution of lightning as observed from space by the Optical Transient Detector. Journal of Geophysical Research: Atmospheres, 108(D1).
- Dabrera G., Murray V., Emberlin J., Ayres J.G., Collier C., Clewlow, Y., Sachon, P., 2012. Thunderstorm asthma: an overview of the evidence base and implications for public health advice. Quarterly Journal of Medicine.
- De Meutter, P., Gerard, L., Smet, G., Hamid, K., Hamdi, R., Degrauwe, D. and P. Termonia, 2015. Predicting small-scale, short-lived downbursts: Case study with the NWP limited-area ALARO model for the Pukkelpop Thunderstorm. Monthly Weather Review, 143(742-756)
- De Rigo, D., Bosco, C., San-Miguel-Ayanz, J., Houston Durrant, T., Barredo, J. I., Strona, G., Caudullo, G., Di Leo, M., Boca, R., 2016. Forest Resources in Europe: an overview on ecosystem services, disturbances and threats. In: San-Miguel-Ayanz, J., de Rigo, D., Caudullo, G., Houston Durrant, T., Mauri, A. (Eds.), European Atlas of Forest Tree Species. Publ. Off. EU, Luxembourg, pp. e015b50+. http://forest.jrc.ec.europa.eu/european-atlas-of-forest-tree-species/, [accessed 22 April, 2017].

Della Marta, P.M., Mathis, H., Frei, C., Liniger, M.A., Kleinn, J., Appenzeller, C. 2009. The return period of wind storms over Europe. International Journal of Climatology, 29(3), 437-459.

- Donat, M. G., Pardowitz, T., Leckebusch, G. C., Ulbrich, U., Burghoff, O., 2011. High-resolution refinement of a storm loss model and estimation of return periods of loss-intensive storms over Germany. Natural Hazards and Earth System Sciences, 11, 2821-2833.
- EEA, 2010. Mapping the impacts of natural hazards and technological accidents in Europe. An overview of the last decade. EEA Technical Report No 13/2010.
- Elsom, D.M., 2015. Striking reduction in the annual number of lightning fatalities in the United Kingdom since the 1850s. Weather, 70 (9), 251-257.
- Elsom, D.M., Webb, J. D., 2014. Deaths and injuries from lightning in the UK, 1988–2012. Weather 69(8), 221-226.

Emanuel, K., 2003. Tropical cyclones. Annual Review of Earth and Planetary Sciences, 31(1), 75.

Fink, A.H., Brücher, T., Ermert, V., Krüger, A., Pinto, J.G.. 2009. The European storm Kyrill in January 2007: synoptic evolution, meteorological impacts and some considerations with respect to climate change. Natural Hazards and Earth System Sciences, 9(2), 405-423.

Frame, T.H., Methven, J., Roberts, N. M., Titley, H. A., 2015. Predictability of Frontal Waves and Cyclones. Weather and Forecasting, 30(5), 1291-1302.

- Franklin, J.L., 2006. Tropical cyclone report: Hurricane Vince, 8-11 October 2005. National Hurricane Center.
- Gardiner, B., Blennow, K., Carnus, J. M., Fleischer, P., Ingemarson, F., Landmann, G., Lindner, M., Marzano, M., Nicoll, B., Orazio, C., Peyron, J. L., Reviron, M. P., Schelhaas, M. J., Schuck, A., Spielmann, M., Usbeck, T., 2011. Destructive storms in european forests: past and forthcoming impacts.. European Forest Institute for European Commission. http://ec.europa.eu/environment/forests/ pdf/STORMS%20Final_Report.pdf, [accessed 22 April, 2017].

Gatzen, C., 2004. A derecho in Europe: Berlin, 10 July 2002. Weather and Forecasting, 19(3), 639-645.

- Gebhardt, C., Theis, S. E., Paulat, M., Bouallègue, Z. B., 2011. Uncertainties in COSMO-DE precipitation forecasts introduced by model perturbations and variation of lateral boundaries', Atmospheric Research 100(2), 168-177.
- Goldman, A., Eggen, B., Golding, B. and Murray, V., 2013. The health impacts of windstorms: a systematic literature review. Public Health 128(1), 3-28.
- Groenemeijer, P., Kühne, T., 2014. A climatology of tornadoes in Europe: Results from the European Severe Weather Database. Monthly Weather Review 142(12), 4775-4790.
- Haarsma, R.J., Hazeleger, W., Severijns, C., de Vries, H., Sterl, A., Bintanja, R., van Oldenborgh, G.J., and H.W. Van den Brink, 2013. More hurricanes to hit western Europe due to global warming. Geophysical Research Letters 40, 1–6.

Anderson, G., Klugmann, D., 2014. A European lightning density analysis using 5 years of ATDnet data. Natural Hazards and Earth System Sciences 14(4), 815-829.

Hand, W.H., Cappelluti, G., 2011. A global hail climatology using the UK Met Office convection diagnosis procedure (CDP) and model analyses. Meteorological Applications, 18(4), 446-458.

Heimann, D., Kurz, M., 1985. The Munich Hailstorm of July 12,1984: A Discussion of the Synoptic Situation.

Heizenreder, D. Joe, P., Hewson, T. D., Wilson, L., Davies, P., de Coning, E., 2015. Development of applications towards a High Impact weather Forecast System. In: Brunet, G., Jones, S., Ruti, P. M. (eds), Seamless prediction of the earth system: from minutes to months (WMO-N 1156), World Meteorological Organization, 419-443.

Hewson, T.D., 2006. New Approaches to Verifying Forecasts of Hazardous Weather. Extended abstracts, 2nd THORPEX International Science Symposium, Landshut, Germany. 258–259.

Hewson, T.D., Neu, U., 2015. Cyclones, windstorms and the IMILAST project. Tellus A, 67.

Holle, R.L., 2008. Annual rates of lightning fatalities by country. In: Preprints of the International Lightning Detection Conference, 21-23.

Holle, R.L., 2016. A Summary of Recent National-Scale Lightning Fatality Studies. Weather, Climate, and Society, 8(1), 35-42.

- Holle, R.L., López, R. E., Navarro, B. C. 2005. Deaths, injuries, and damages from lightning in the United States in the 1890s in comparison with the 1990s. Journal of Applied Meteorology, 44(10), 1563-1573.
- Hoskins, B.J. and Hodges, K. I. 2002. New perspectives on the Northern Hemisphere winter storm tracks. Journal of the Atmospheric Sciences 59(6), 1041-1061.
- IPCC, 2014. Climate Change 2014: Synthesis Report. Contribution of Working Groups I, II and III to the Fifth Assessment Report of the Intergovernmental Panel on Climate Change [Core Writing Team, R.K. Pachauri and L.A. Meyer (eds.)]. IPCC, Geneva, Switzerland, 151 pp.
- Kox, T., Gerhold, L., Ulbrich, U., 2015. Perception and use of uncertainty in severe weather warnings by emergency services in Germany. Atmospheric Research, 158, 292-301.
- Lavers, D.A, Richardson, D.S., Pappenberger, F., Hewson, T.D., Zsoter, E., Haiden, T., Carr, H., Rabier, F., 2016. An assessment of recent extreme rainfall events relative to a measure of maximum potential rainfall. ECMWF Report to the National Flood Resilience.

Leckebusch, G.C., Ulbrich, U., Fröhlich, L., Pinto, J. G, 2007. Property loss potentials for European midlatitude storms in a changing climate. Geophysical Research Letters, 34(5).

- Lorenz, R.D., 2008. Atmospheric electricity hazards. In: Leblanc, F., Aplin, K., Yair, Y., et al. (eds), Planetary Atmospheric Electricity, Springer, New York, NY, 287-294.
- Mackerras, D., Darveniza, M., Orville, R.E., Williams, E.R., Goodman, S.J., 1998. Global lightning: Total, cloud and ground flash estimates. Journal of Geophysical Research: Atmospheres, 103(D16), 19791-19809.
- Magnusson, L., Bidlot, J.R., Lang, S.T., Thorpe, A., Wedi, N., Yamaguchi, M., 2014. Evaluation of medium-range forecasts for hurricane Sandy. Monthly Weather Review, 142(5), pp.1962-1981.
- Majumdar, S.J., Torn, R.D., 2014. Probabilistic verification of global and mesoscale ensemble forecasts of tropical cyclogenesis. Weather and Forecasting, 29(5), 1181-1198.
- Meyer, R.J., Baker, E.J., Broad, K.F., Czajkowski, J., Orlove, B., 2014. The dynamics of hurricane risk perception: Real-Time Evidence from the 2012 Atlantic Hurricane Season. American Meteorological Society.

Mitchell-Wallace, K., Mitchell, A. 2007. Report of the Willis Research Network.

- Montgomery, M.T., Davis, C., Dunkerton, T., Wang, Z., Velden, C., Torn, R., Majumdar, S.J., Zhang, F., Smith, R.K., Bosart, L. Bell, M.M., 2012. The Pre-Depression Investigation of Cloud-Systems in the Tropics (PREDICT) experiment: Scientific basis, new analysis tools, and some first results. Bulletin of the American Meteorological Society 93(2), 153.
- MunichRe, 2016. Loss potential from severe thunderstorms in Europe is increasing New method for analysing loss data highlights the benefits of prevention. https://www.munichre.com/en/media-relations/publications/press-releases/2016/2016-03-02-press-release/index.html, [accessed 11 April, 2017].
- Murray V., Venables K., Laing-Morton T., Partridge M., Thurston J. and D. Williams, 1994. Thunderstorm Associated Asthma: A detailed analysis of environmental factors. BMJ 309, 131-2.
- Nuissier, O., Marsigli, C., Vincendon, B., Hally, A., Bouttier, F., Montani, A. and T. Paccagnella, 2016. Evaluation of two convectionpermitting ensemble systems in the HyMeX Special Observation Period (SOP1) framework. Quarterly Journal of the Royal Meteorological Society 142(S1), 404-418.
- Petroliagis, T. I., Pinson, P., 2014. Early warnings of extreme winds using the ECMWF Extreme Forecast Index. Meteorological Applications, 21(2), pp.171-185.
- Pinto, J.G., Bellenbaum, N., Karremann, M.K., Della-Marta, P.M., 2013. Serial clustering of extratropical cyclones over the North Atlantic and Europe under recent and future climate conditions. Journal of Geophysical Research: Atmospheres 118(22).
- Pocakal, D., Vecenaj, Z., Stalec, J. 2009. Hail characteristics of different regions in continental part of Croatia based on influence of orography. Atmospheric Research 93, 516-525.

Price, C., 2009. Will a drier climate result in more lightning?. Atmospheric Research, 91(2), 479-484.

- RAIN Project Security Sensitivity Committee Deliverable Evaluation, 2016. Risk Analysis of Infrastructure Networks in Response to Extreme Weather.. http://rain-project.eu/wp-content/uploads/2016/09/D2.5_REPORT_final.pdf, [accessed 11 April, 2017].
- Roberts, J.F., Champion, A.J., Dawkins, L.C., Hodges, K.I., Shaffrey, L.C., Stephenson, D. B. , Stringer, M. A., Thornton, H. E., Youngman, B. D., 2014. The XWS open access catalogue of extreme European windstorms from 1979 to 2012. Natural Hazards and Earth System Sciences 14, 2487-2501.

Ulbrich, U., Leckebusch, G.C., Pinto, J.G. 2009. Extra-tropical cyclones in the present and future climate: a review. Theoretical and Applied Climatology 96(1-2), 117-131.

- Venables, K.M., Allitt, U., Collier, C.G., Emberlin, J., Greig, J.B., Hardaker, P.J., Highham, J.H., Laing-Morton, T., Maynard, R.L., Murray, V., Strachan, D. and R.D, 1997. Thunderstorm-related asthma—the epidemic of 24/25 June 1994. Clinical and Experimental Allergy 27, 725-36.
- Vié, B., Nuissier, O., Ducrocq, V. 2011. Cloud-resolving ensemble simulations of Mediterranean heavy precipitating events: uncertainty on initial conditions and lateral boundary conditions. Monthly Weather Review 139(2), 403-423.
- Welker, C., Martius, O., Stuckl, P., Bresch, D., Dierer S. and S. Brönnimann, 2016. Modelling economic losses of historic and pres-

ent-day high-impact winter windstorms in Switzerland. Tellus A, 68, 29546.

- WMO, 2017. Warnings system. https://www.wmo.int/pages/prog/dra/eguides/index.php/en/5-functions/5-5-warnings-systems , [accessed 11 April, 2017].
- Wurman, J., Dowell, D., Richardson, Y., Markowski, P., Rasmussen, E., Burgess, D., Wicker, L., Bluestein, H.B., 2012. The second verification of the origins of rotation in tornadoes experiment: VORTEX2. Bulletin of the American Meteorological Society 93(8), 1147-1170.
- Zappa, G., Shaffrey, L.C., Hodges, K.I. 2013. The ability of CMIP5 models to simulate north Atlantic extratropical cyclones. Journal of Climate 26(15), 5379-5396.

3.8 Meteorological risk: extreme temperatures

- Adams, C.R., 1997. Impacts of temperature extremes. Report of Workshop on the Social and Economic Impacts of Weather, Boulder, CO.
- Alexander, P.J., Fealy, R. and Mills, G.M., 2016. Simulating the impact of urban development pathways on the local climate: A scenario-based analysis in the greater Dublin region, Ireland. Landscape and Urban Planning 152, 72-89.
- Allen, L., Lindberg, F. and Grimmond, C.S.B., 2011. Global to city scale urban anthropogenic heat flux: model and variability. International Journal of Climatology 31(13), 1990-2005.
- Allen, M.J., Sheridan, S.C., 2016. Spatio-temporal changes in heat waves and cold spells: an analysis of 55 US cities. Physical Geography, 37(3-4), 189-209.
- Analitis, A., Katsouyanni, K., Biggeri, A., Baccini M., Forsberg B., Bisanti L., Kirchmayer U., Ballester F., Cadum E., Goodman P.G., Hojs A., Sunyer J., Tiittanen P., Michelozzi, P., 2008. Effects of cold weather on mortality: results from 15 European cities within the PHEWE project. American Journal of Epidemiology 168(12), 1397- 1408.

Anderson, G.B., 2014. Tolstoy's heat waves: Each catastrophic in its own way?. Epidemiology, 253, 365-367.

- Antics, A., Pascal, M., Laaidi, K., Wagner, V., Corso, M., Declercq, C., Beaudeau, P., 2013. A simple indicator to rapidly assess the short-term impact of heat waves on mortality within the French heat warning system. International Journal of Biometeorology 57(1) 75-81.
- Arblaster, J.M., Alexander, L.V., 2012. The impact of the El Nino-Southern Oscillation on maximum temperature extremes. Geophysical Research Letters 39(20).
- Arbuthnott, K., Hajat, S., Heaviside, C. and Vardoulakis, S., 2016. Changes in population susceptibility to heat and cold over time: assessing adaptation to climate change. Environmental Health, 15 (Suppl 1), 33.
- Arnfield, A.J., 2003), Two decades of urban climate research: A review of turbulence, exchanges of energy and water, and the urban heat island. International Journal of Climatology 23(1), 1-26.
- Azevedo, J.A., Chapman, L., Muller, C.L., 2016. Quantifying the daytime and night-time urban heat island in Birmingham, UK: A comparison of satellite derived land surface temperature and high-resolution Air temperature observations. Remote Sensing 8(2), 153.
- Baccini, M., Biggeri, A., Accetta, G., Kosatsky, T., Katsouyanni, K., Analitis, A., Anderson, H.R., Bisanti, L., D'Ippoliti, D., Danova, J., Forsberg, B., Medina, S., Paldy, A., Rabczenko, D., Schindler, A., Michelozzi, P., 2008. Heat effects on mortality in 15 European cities. Epidemiology 19(5), 711-719.
- Barlow, K.M., Christy, B.P., O'Leary, G.J., Riffkin, P.A., Nuttall, J.G., 2015. Simulating the impact of extreme heat and frost events on wheat crop production: A review. Field Crops Research 171, 109-119.
- Bassil, K.L., Cole, D.C. (2010), Effectiveness of Public Health Interventions in Reducing Morbidity and Mortality during Heat Episodes: a Structured Review. International Journal of Environmental Research and Public Health 7(3), 991-1001.
- Basu, R., 2009. High ambient temperature and mortality: a review of epidemiologic studies from 2001 to 2008. Environmental Health, 8, 40.
- Berrocal, V.J., Raftery, A.E., Gneiting, T., 2010. Probabilistic weather forecasting for winter road maintenance. Journal of the American Statistical Association 105(490), 522-537.
- Best, M.J., Grimmond, C.S.B., 2015. Key conclusions of the first international urban land surface model comparison project. Bulletin of the American Meteorological Society 96(5), 805-818.
- Boe, J., Cassou, C., Terray, L., Parey, S., Dubus, L., 2010. Link between large-scale atmospheric circulation and heatwaves for seasonal forecasting and climate change impact studies. Houille Blanche-Revue Internationale De L Eau, 4, 7-71.
- Bouchama, A., Dehbi, M., Mohamed, G., Matthies, F., Shoukri, M., Menne, B., 2007. Prognostic factors in heat wave related deaths: a meta-analysis. Archives of Internal Medicine 167(20), 2170-2176.
- Bulajic-Kopjar, M., 2000. Seasonal variations in incidence of fractures among elderly people. Injury and Prevention 6(1), 16-19.
- Bunker, A., Wildenhain, J., Vandenbergh, A., Henschke, N., Rocklöv, J., Hajat, S., Sauerborn, R., 2016. Effects of air temperature on climate-sensitive mortality and morbidity outcomes in the elderly; a systematic review and meta-analysis of epidemiological evidence. EBioMedicine 6, 258-68.
- Burgess, M.L., Klingaman, N.P., 2015. Atmospheric circulation patterns associated with extreme cold winters in the UK. Weather 70(7), 211-217.
- Carmona, R., Díaz, J., Mirón, I.J., Ortiz, C., Luna, M.Y., Linares, C., 2016. Mortality attributable to extreme temperatures in Spain: A comparative analysis by city. Environment International 91, 22–28.
- Cassou, C., Laurent Terray, L., Phillips, A. S., 2005. Tropical Atlantic influence on European heat waves. Journal of Climate 18, 2805-2811.
- Cerruti, B.J., Decker, S. G., 2012. A statistical forecast model of weather-related damage to a major electric utility. Journal of Applied Meteorology and Climatology 51(2), 191-204.
- Chapman, L., Muller, C.L, Young, D.T., Warren, E.L., Grimmond, C.S.B., Cai, X-M., Ferranti, E.J.S., 2015. The Birmingham urban climate laboratory: An open meteorological test bed and challenges of the smart city. Bulletin of the American Meteorological Society 96(9), 1545-1560.

- Chen, F., Bornstein, R., Grimmond, S., Li, J., Liang, X., Martilli, A., Miao, S., Voogt, J., Wanget, Y., 2012. Research priorities in observing and modelling urban weather and climate. Bulletin of the American Meteorological Society 93(11), 1725-1728.
- Chiu, C., Vagi, S.J., Wolkin, A. F., Martin, J.P., Noe, R.S., 2014. Evaluation of the National Weather Service extreme cold warning experiment in North Dakota. Weather Climate and Society 6(1), 22-31.
- Choi, Y., Kang, S.L., Hong, J., Grimmond, S., Davis, K.J., 2013. A next-generation weather information service engine (WISE) customized for urban and surrounding rural areas. Bulletin of the American Meteorological Society 94(8), ES114-ES117.
- Collins, K.J., 1986. Low indoor temperatures and morbidity in the elderly. Age and Ageing 15(4), 212-220.
- Conlon, K.C., Rajkovich, N.B., White-Newsome, J.L., Larsen, L., O'Neill, M.S., 2011. Preventing cold-related morbidity and mortality in a changing climate. Maturitas 69(3), 197-202.
- Coutts, A.M, Daly, E., Beringer, J., Tapper, N.J., 2013. Assessing practical measures to reduce urban heat: green and cool roofs. Building and Environment, 70, 266–276.
- Cutter, S., Osman-Elasha, B., Campbell, J., Cheong, S. M., McCormick, S., Pulwarty, R., Supratid, S., Ziervogel, G., 2012. Managing the risks from climate extremes at the local level. In: Field, C.B., Barros, V., Stocker, T.F., Qin, D., Dokken, D.J., Ebi, K.L., Mastrandrea, M.D., Mach, K.J., Plattner, G.-K., Allen, S.K., Tignor, M., Midgley, P.M. (eds), 2012. Managing the Risks of Extreme Events and Disasters to Advance Climate Change Adaptation. A Special Report of Working Groups I and II of the Intergovernmental Panel on Climate Change (IPCC), Cambridge University Press, Cambridge, UK, and New York, NY, USA,291–338.
- D'Ippoliti, D., Michelozzi, P., Marino, C., de'Donato, F., Menne, M., Katsouyanni, K., Kirchmayer, U., Analitis, A., Medina-Ramon, M., Paldy, A., Atkinson, R., Kovats, S., Bisanti, L., Schneider, A., Lefranc, A., Inigez C., Perucci, C.A., 2010. The impact of heat waves on mortality in 9 European cities: results from the EuroHEAT project. Environmental Health 9, 37.
- Degaetano, A.T., Belcher, B.N., Spier, P.L., 2008. Short-term ice accretion forecasts for electric utilities using the weather research and forecasting model and a modified precipitation-type algorithm. Weather and Forecasting 23(5), 838-853.
- Della-Marta, P.M., Haylock, M.R., Luterbacher, J., Wanner, H., 20070. Doubled length of western European summer heat waves since 1880. Journal of Geophysical Research: Atmospheres, 112.
- Donat, M.G., Alexander, L.V., Yang, H., Durre I., Vose, R., Dunn, R.J.H., Willett, M., Aguilar, E., Brunet, M., Caesar, J., Hewitson, B., Jack, C., Klein Tank, A.M.G., Kruger, A.C., Marengo, J., Peterson, T.C., Renom, M., Oria Rojas, C., Rusticucci, M., Salinger, J., Elrayah, A.S., Sekele, S.S., Srivastava, A.K., Trewin, B., Villarroel, C., Vincent, L.A., Zhai, P., Zhang, X., Kitching, S., 2013. Updated analyses of temperature and precipitation extreme indices since the beginning of the twentieth century: The HadEX2 dataset. Journal of Geophysical Research: Atmospheres 118, 1–16.
- Donat, M.G., Peterson, T.C., Brunet, M., King, A.D., Almazroui, M., Kolli, R.K., Boucherf, D., Al-Mulla, A.Y., Youssouf Nour, A., Aly, A.A., Nada, T.A.A., Al Dashti, H.A., Salhab, T.G., El Fadli, K.I., Muftah, M.K., Eida, S.D., Badi, W., Driouech, F., El Rhaz, K., Abubaker, M.J.Y., Ghulam, A.S., Erayah, A.S., Mansour M.B., Alabdouli, W.O., Al Shekaili, M.N., 2014. Changes in extreme temperature and precipitation in the Arab region: long-term trends and variability related to ENSO and NAO. International Journal of Climatology 34, 581–592.Easterling, D.R., Kunkel, K.E., Wehner, M.F., Sun, L., 2016. Detection and attribution of climate extremes in the observed record. Weather and Climate Extremes 11, 17-27.

Ebi, K., 2007. Towards an early warning system for heat events. Journal of Risk Research 10(5), 729-744.

- ECMWF, n.d. Sub-seasonal to seasonal forecast. http://www.ecmwf.int/en/research/projects/s2s/charts/s2s/, [accessed 22 April, 2017].
- Eliasson, I., 2000. The use of climate knowledge in urban planning. Landscape and Urban Planning 48(1-2).
- EM-DAT, 2009. The International Disaster Database. Centre for Research on the Epidemiology of Disasters (CRED). http://www. emdat.be/database, [accessed 12 April, 2017].
- ERA-20C, n.d. ECMWF's first atmospheric reanalysis of the 20th century, from 1900-2010. http://www.ecmwf.int/en/research/climate-reanalysis/era-20c, [accessed 22 April, 2017].

Fischer, E.M., 2014. Autopsy of two mega-heatwaves. Nature Geoscience 7(5), 332-333.

Fouillet, A., Rey, G., Wagner, V., Laaidi, K., Empereur-Bissonnet, P., Le Tertre, A., Frayssinet, P., Bessemoulin, P., Laurent, F., De Crouy-Chanel, P., Jougla, E., Hémon, D., 2008. Has the impact of heat waves on mortality changed in France since the European heat wave of summer 2003?: A study of the 2006 heat wave. International Journal of Epidemiology 37(2), 309-317.

Fralick, M., Denny, C.J., Redelmeier, D.A., 2013. Drowning and the Influence of Hot Weather. PLOS One.

- Franklin, B.A., Bonzheim, K., Gordon, S., Timmis, G.C., 1996. Snow shovelling: a trigger for acute myocardial infarction and sudden coronary death. American Journal of Cardiology 15(10), 855-858.
- Gasparrini, A., Guo, Y., Hashizume M., Lavigne, E., Zanobetti, A., Schwartz, J., Tobias, A., Tong, S., Rocklöv, J., Forsberg, B., Leone, M., De Sario, M., Bell, M.L., Guo, Y-L., Wu, C-F., Kan, H., Yi, S-M., de Sousa Zanotti, M., Coelho, S., Saldiva, P.H.N., Honda, Y., Kim, H., Armstrong, B., 2015. Mortality risk attributable to high and low ambient temperature: a multi-country observational study. Lancet 386, 369-375.
- Ghosh, R.E., Close, R., McCann, L.J., Crabbe, H., Garwood, K., Hansell, A.L., Leonardi, G., 2016. Analysis of hospital admissions due to accidental non-fire-related carbon monoxide poisoning in England, between 2001 and 2010. Journal of Public Health 38(1), 76-83.
- Glantz, M.H. (2004), 'Usable Science 8: Early Warning Systems: Do's and Don'ts', Report of Workshop (Shanghai, China, 20–23 October 2003) (http://www.riskred.org/fav/glantz2003.pdf),
- Hajat, S., Kovats, S., Lachowycz, K., 2007. Heat-related and cold-related deaths in England and Wales: who is at risk?. Occupational and Environmental Medicine 64(2), 93-100.
- Hajat, S., Sheridan, S., Allen, M., Pascal, M., Laaidi, K., Yagouti, A., Bickis, U., Tobias, A., Bourque, D., Armstrong, B.G., Kosatsky, T., 2010. Heat-health warning systems: a comparison of the predictive capacity of different approaches to identifying dangerously hot days. American Journal of Public Health 100(6), 1137-1144.
- Hamilton, I., Stocker, J., Evans, S., Davies, M., Carruthers, D., 2014. The impact of the London Olympic Parkland on the urban heat island. Journal of Building Performance Simulation 7(2), 119-132.
- Hanna, E.G., Kjellstrom, T., Bennett, C., Dear, K., 2011. Climate change and rising heat: population health implications for working people in Australia. Asia Pacific Journal of Public Health 23, 145–265.

Hansen, A., Bi, P., Nitschke, M., Pisaniello, D., Newbury, J., Kitson, A., 2011. Perceptions of heat-susceptibility in older persons: barriers to adaptation. International Journal of Environmental Research and Public Health 8(12), 4714-4728.

Hatfield, J.L., Prueger, J.H., 2015. Temperature extremes: Effect on plant growth and development. Weather and Climate Extremes 10(Part A), 4-10.

Honjo, T., Yamato, H., Mikami, T., 2015. Network optimization for enhanced resilience of urban heat island measurements. Sustainable Cities and Society 19, 319-330.

Hou, P., Wu, S., 2016. Long-term changes in extreme air pollution meteorology and the implications for air quality. Scientific Reports 6(23792),

Hoy, A., Sepp, M., Matschullat, J., 2013. Large-scale atmospheric circulation forms and their impact on air temperature in Europe and northern Asia. Theoretical and Applied Climatology 113(3-4), 643-658.

Hu, L., Monaghan, A.J., Brunsell, N. A., 2015. Investigation of Urban Air Temperature and Humidity Patterns during Extreme Heat Conditions Using Satellite-Derived Data. Journal of Applied Meteorology and Climatology 54(11), 2245-2259.

Hu, X.-M., Xue, M., Klein, P.M., Illston, B.G., Chen, S., 2016. Analysis of urban effects in Oklahoma City using a dense surface observing network. Journal of Applied Meteorology and Climatology 55(3), 723-741.

Iamarino, M., Beevers, S., Grimmond, C. S. B., 2012. High-resolution (space, time) anthropogenic heat emissions: London 1970-2025. International Journal of Climatology 32(11), 1754-1767.

Ilkka, J., Tuomenvirta, H., Vaino, N., 2012. The variability of winter temperature, its impacts on society, and the potential use of seasonal forecasts in Finland. Weather 67(12), 328-332.

Inouye, D.W., 2000. The ecological and evolutionary significance of frost in the context of climate change. Ecology Letters 3(5), 457-463.

Jin, M.S., 2012. Developing an Index to Measure Urban Heat Island Effect Using Satellite Land Skin Temperature and Land Cover Observations. Journal of Climate 25(18), 6193-6201.

Kalkstein, L.S., Greene, S., Mills, D.M., Samenow, J., 2011. An evaluation of the progress in reducing heat-related human mortality in major U.S. cities. Natural Hazards 56(1), 113-129.

Kenyon, J., Hegerl, G., 2008. Influence of modes of climate variability on global temperature extremes. Journal of Climate 21(15), 3872–3889.

Kim, Y.H., Min, S.K., Zhang, X., Zwiers, F., Alexander, L.V., Donat, M.G., Tung, Y.S., 2015. Attribution of extreme temperature changes during 1951–2010. Climate Dynamics 46, 1769-1782.

Klok, E.J., Tank, A. M. G. K., 2009. Updated and extended European dataset of daily climate observations. International Journal of Climatology 29(8), 1182-1191.

Kovats, S.R., Ebi, K.,2006. Heatwaves and public health in Europe. European Journal of Public Health 16(6), 592–599.

Lenzholzer, S., Brown, R.D.,2016. Post-positivist microclimatic urban design research: A review. Landscape and Urban Planning, 153, 111-121.

Lhotka, O., Kysely, J., 2015. Characterizing joint effects of spatial extent, temperature magnitude and duration of heat waves and cold spells over Central Europe. International Journal of Climatology 35(7), 1232-1244.

Linares, C., Diaz, J.,2008. Impact of high temperatures on hospital admissions: comparative analysis with previous studies about mortality (Madrid). European Journal of Public Health 18(3), 317-322.

Loridan, T., Grimmond, C.S.B., 2012. Multi-site evaluation of an urban land-surface model: intra-urban heterogeneity, seasonality and parameter complexity requirement. Quarterly Journal of the Royal Meteorological Society 138(665), 1094-1113.

Love, G., Soares, A., Püempel, H., 2010. Climate change, climate variability and transportation. Procedia Environmental Sciences 1, 130-145.

Lowe, R., Garcia-Diez, M., Ballester, J., Ceswick, J., Robine, J.M., Herrmann, F.R., Rodo, X., 2016. Evaluation of an early-warning system for heat wave-related mortality in Europe: implications for sub-seasonal to seasonal forecasting and climate services. International Journal of Environmental Research and Public Health 13(2), 206.

Matsueda, S., Takaya, Y., 2015. The global influence of the Madden–Julian Oscillation on extreme temperature events. Journal of Climate 28, 4141-4151.

Mayes, J., 2012. From Observations to Forecasts — concluding article (Part 15) Opportunities and challenges for today's operational weather forecasters. Weather 67(4), 100-107.

McGregor, G.R., Bessemoulin, P., Ebi, K. and Menne, B., 2015. Heatwaves and Health: Guidance on Warning-System Development. World Meteorological Organization Publication 1142.

McGregor, G.R., Cox, M., Cui, Y., Cui, Z., Davey, M.K., Graham, R.F., Brookshaw, A., 2006. Winter-season climate prediction for the U.K. health sector. Journal of Applied Meteorology and Climatology 45(12), 1782-1792.

McGregor, G.R., Ebi, K., Menne, B., Bessmoulin, P., 2015. Heatwaves and Health: Guidance on Warning System Development. WMO Report 1142, World Meteorological Organization, Geneva.

McGregor, G.T., 2015. Climatology in support of climate risk management. Progress in Physical Geography 39(4), 536-553.

Menne, M.J., Durre, I., Vose, R. S., Gleason, B.E., Houston, T.G., 2012. An overview of the Global Historical Climatology Network daily database. Journal of Climate 29, 897-907.

Mills, G., Cleugh, H., Emmanuel, R., 2010. Climate information for improved planning and management of mega cities (needs perspective), Procedia Environmental Sciences 1, 228-246.

Mitchell, D., Heaviside, C., Vardoulakis, S., Huntingford, C., Masato, G., Guillod, B.P., Benoit, P., Frumhoff, P., Bowery, A., Wallom, D., Allen, M., 2016. Attributing human mortality during extreme heat waves to anthropogenic climate change. Environmental Research Letters 11(7), 074006.

Montero, J.C., Mirón, I.J., Criado-Álvarez, J.J., Linares, C., Díaz, J., 2010. Mortality from cold waves in Castile-La Mancha, Spain. Science of the Total Environment 408(23), 5768-5774.

Montero, R., Juan C., Miron, P., Isidro J., Criado-Alvarez, J.J., 2010. Heat health warning systems: possibilities of improvement. Revista Espanola de Salud Publica 84,(2), 137-149.

Moore, G.W.K., Renfrew, I. A., 2012. Cold European winters: interplay between the NAO and the East Atlantic mode. Atmospheric

Science Letters 13(1), 1-8.

Muller, C.L., Chapman, L., Grimmond, C.S.B., 2013. Sensors and the city: a review of urban meteorological networks. International Journal of Climatology 33(7), 1585-1600.

Muller, C.L., Chapman, L., Grimmond, C.S.B., 2013. Toward a Standardized Metadata Protocol for Urban Meteorological Networks. Bulletin of the American Meteorological Society 94(8), 1161-1185.

Nairn, J.R., Fawcett, R.J.B., 2015. The excess heat factor: a metric for heatwave intensity and its use in classifying heatwave severity. International Journal of Environmental Research and Public Health 12(1), 227-253.

Nakai, S., Sato, T., Atsushi, S., Sato, A., Hirashima, H., Nemoto, M., Motoyoshi, H., Iwamoto, K., Misumi, R., Kamiishi, I., Kobayashi, T., Kosugi, K., Yamaguchi, S., Abe, O., Ishizakaa, M. 2012. A Snow Disaster Forecasting System (SDFS) constructed from field observations and laboratory experiments. Cold Regions Science and Technology 70, 53-61.

Norton, B.A., Coutts, A.M., Livesley, S., Harris, R.J., Hunter, A.M., Williams, N.S.G., 2015. Planning for cooler cities: A framework to prioritise green infrastructure to mitigate high temperatures in urban landscapes. Landscape and Urban Planning 134, 127-138.

Nygaard, B.E.K., Agustsson, H., Somfalvi-Toth, K., 2013. Modelling wet snow accretion on power lines: improvements to previous methods using 50 years of observations. Journal of Applied Meteorology and Climatology 52(10), 2189-2203.

Offerle, B., Grimmond, C.S.B., Fortuniak, K., 2005. Heat storage and anthropogenic heat flux in relation to the energy balance of a central European city centre. International Journal of Climatology 25(10), 1405-1419.

Ono, Y., Naigaishi, M., 2015. National disaster databases: An essential foundation for disaster risk reduction policies and disaster-related sustainable development goals and targets. In: Davis, I., Yanagisawa, K., Georgieva, K. (eds), 2015. Disaster Risk Reduction for Economic Growth and Livelihood: Investing in Resilience and Development. Routledge, New York, NY, 241-258.

Otte im Kampe, E., Kovats, S., Hajat, S., 2016. Impact of high ambient temperature on unintentional injuries in highincome countries: a narrative systematic literature review. BMJ Open 6(2), e010399

Palin, E.J., Scaife, A.A., Wallace, E., Pope, E.C.D., Arribas, A., Brookshaw, A., 2016. Skilful seasonal forecasts of winter disruption to the UK transport system. Journal of Applied Meteorology and Climatology 55(2), 325-344.

Parker, T.J., Berry, G.J., Reeder, M.J. and Nicholls, N., 2014. Modes of climate variability and heat waves in Victoria, southeastern Australia. Geophysical Research Letters 41(19), 6926-6934.

Pascal, M., Wagner, V., Le Tertre, A., Laaidi, K., Honore, C., Benichou, F., Beaudeau, P., 2013. Definition of temperature thresholds: the example of the French heat wave warning system. International Journal of Biometeorology 57(1), 21-29.

Perkins, S.E., Alexander, L.V., 2013. On the measurement of heat waves. Journal of Climate 26(13), 4500-4517.

Phelan, P.E., Kaloush, K., Miner, M., Golden, J., Phelan, B., Silva, H., Taylor, R.A., 2015. Urban heat island: mechanisms, implications, and possible remedies. Annual Review of Environment and Resources 40, 285-307.

Quesada, B., Vautard, R., Yiou, P., Hirschi, M., Seneviratne, S.I., 2012. Asymmetric European summer heat predictability from wet and dry southern winters and springs. Nature Climate Change 2(10), 736-741.

Rahmani, E., Friederichs, P. and Keller, J., 2016. Development of an effective and potentially scalable weather generator for temperature and growing degree-days. Theoretical and Applied Climatology 124(3-4), 1167-1186.

Reckien, D., Flacke, J., Dawson, R. J., Heidrich, O., Olazabal, M., Foley, A., Hamann, J.J-P., Orru, H., Salvia, M., De Gregorio Hurtado, S., Geneletti, D., Pietrapertosa, F., 2014. Climate change response in Europe: what's the reality? Analysis of adaptation and mitigation plans from 200 urban areas in 11 countries. Climatic Change 122(1-2), 331-340.

Riehm, M., Nordin, L., 2012. Optimization of winter road maintenance energy costs in Sweden: a critique of site-specific frost warning techniques. Meteorological Applications 19(4), 443-453.

Robinson, P.J., 2001. On the definition of a heat wave. Journal of Applied Meteorology 40(4), 762-775.

Rodwell, M.J., Magnusson, L., Bauer, P., Bechtold, P., Bonavita, M., Cardinali, C., Diamantakis, M., Earnshaw, P., Garcia-Mendez, A., Isaksen, L., Källén, E., Klocke, D., Lopez, P., McNally, T., Persson, A., Prates, F., Wedi, N., 2013. Characteristics of occasional poor medium range weather forecasts for Europe. Bulletin of the American Meteorological Society 94, 1393-1405.

Roldsgaard, J.H., Christos, T. Faber, M.H., 2015. On the value of forecasting in cable ice risk management. Structural Engineering International 25(1), 61-70.

Russo, S., Dosio, A., Graversen, R.G., Sillmann, J., Carrao, H., Dunbar, M.B., Singleton, A., Montagna, P., Barbola, P., Vogt, J.V., 2014. Magnitude of extreme heat waves in present climate and their projection in a warming world. Journal of Geophysical Research: Atmospheres 119(22), 12500-12512.

Ryti, N.R., Guo Y., Jaakkola, J.J., 2016. Global association of cold spells and adverse health effects: a systematic review and meta-analysis. Environmental Health Perspectives 124, 12-22.

Scaife, A.A., Folland, C.K., Alexander, L., Moberg, A., Knight, J.R., 2008. European climate extremes and the North Atlantic Oscillation. Journal of Climate 21, 72-83.

Schar, C., 2016. Climate extremes: The worst heat waves to come. Nature Climate Change, 6, 128-129.

Seneviratne, S.I., Nicholls, N., Easterling, D., Goodess, C.M., Kanae, S., Kossin, K., Luo, Y., Marengo, J., McInnes, K., Rahimi, M., Reichstein, M., Sorteberg, M., Vera, C., Zhang, X., 2012. Changes in climate extremes and their impacts on the natural physical environment. In: Field, C.B., Barros, V., Stocker, Qin, D., Dokken, D.J., Ebi, K.L., Mastrandrea, M.D., Mach, K.J., Plattner, G.K., Allen, S.K., Tignor M., Midgley, P.M., (Eds). Managing the Risks of Extreme Events and Disasters to Advance Climate Change Adaptation A Special Report of Working Groups I and II of the Intergovernmental Panel on Climate Change (IPCC), Cambridge University Press, Cambridge, UK, and New York, NY, USA, 109–230.

Sharma, A., Conry, P., Fernando, H.J.S., Hamlet, A.F., Hellmann, J.J., Chen, F., 2016. Green and cool roofs to mitigate urban heat island effects in the Chicago metropolitan area: evaluation with a regional climate model. Environmental Research Letters 11(6), 064004.

Smith, C., Lindley, S., Levermore, G., 2009. Estimating spatial and temporal patterns of urban anthropogenic heat fluxes for UK cities: the case of Manchester. Theoretical and Applied Climatology 98(1-2), 19-35.

Snyder, R.L., de Melo-Abreu, J.P., 2005. Frost protection: fundamentals, practice and economics. Food and Agriculture Organization of the United Nations.

Soomaroo, L., Murray, V., 2012. Weather and environmental hazards at mass gatherings. PLOS Currents Disasters 4, e4f-ca9ee30afc4.

Steinschneider, S., Brown, C., 2013. A semiparametric multivariate, multisite weather generator with low-frequency variability for use in climate risk assessments. Water Resources Research 49, 7205–7220.

Sun, T., Grimmond, C.S.B., Ni, G.-H., 2016. How do green roofs mitigate urban thermal stress under heat waves?. Journal of Geophysical Research: Atmospheres 121(10), 5320-5335.

Thornes, J.E., Fisher, P.A., Rayment-Bishop, T., Smith, C., 2014. Ambulance call-outs and response times in Birmingham and the impact of extreme weather and climate change. Emergency Medicine Journal 31(3), 220-8.

Tod, A.M., Lusambili, A., Homer, C., Abbott, J., Cooke, J.M., Stocks, A.J., McDaid, K.A., 2012. Understanding factors influencing vulnerable older people keeping warm and well in winter: a qualitative study using social marketing techniques. BMJ Open 2(4), e000922.

Toloo, G., FitzGerald, G., Aitken, P., Verrall, K., Tong, S.L. 2013. Evaluating the effectiveness of heat warning systems: systematic review of epidemiological evidence. International Journal Of Public Health 58(5), 667-681.

Toloo, G., FitzGerald, G., Aitken, P., Verrall, K., Tong, S.L., 2013. Are heat warning systems effective?. Environmental Health 12, 27.

Tong, S., Wang, X.Y., Barnett, A.G., 2010. Assessment of heat-related health impacts in Brisbane, Australia: Comparison of different heatwave definitions. PLOS ONE 5(8), e12155.

Ugolini, F., Massetti, L., Sanesi, G., 2015. Knowledge transfer between stakeholders in the field of urban forestry and green infrastructure: Results of a European survey. Land Use Policy 49, 365-381.

- Uittenbroek, C.J., Janssen-Jansen, L.B., Runhaar, H.A.C., 2013. Mainstreaming climate adaptation into urban planning: overcoming barriers, seizing opportunities and evaluating the results in two Dutch case studies. Regional Environmental Change 13(2), 399-411.
- USAID, 2013. Addressing climate change impacts on infrastructure, preparing for change. United States Agency for International Development (USAID). Engility-International Resources Group (IRG).

Walther, G.-R., Post, E., Convey, P., Menzel, A., Parmesan, C., Beebee, T.J.C., Fromentin, J-M., Hoegh-Guldberg, O., Bairlein, F., 2002. Ecological responses to recent climate change. Nature 416, 389-395.

Wang, W., Liang, T., Huang, X., Feng, Q., Xie, H., Liu, X., Chen, M., Wang, X., 2013. Early warning of snow-caused disasters in pastoral areas on the Tibetan Plateau. Natural Hazards and Earth System Sciences 13(6), 1411-1425.

WHO, 2008. Heat-health action plans. Matthies, F., Bickler, G., Marín, N.C., Hales, S. (Eds.). The Regional Office for Europe of the World Health Organization. Copenhagen , Denmark.

WHO, 2011. Climate change, extreme weather events and public health - Meeting report, 29 – 30 November 2010, Bonn, Germany. The Regional Office for Europe of the World Health Organization. Copenhagen, Denmark.

Wilks, D.S., 2012. Stochastic weather generators for climate-change downscaling, part II: Multivariable and spatially coherent multisite downscaling. Wiley Interdisciplinary Reviews-Climate Change 3, 267-278.

Wolf, T., Chuang, W.C. and McGregor, G.R., 2015. On the science-policy bridge: Do spatial heat vulnerability assessment studies influence policy?. International Journal of Environmental Research and Public Health 2(10), 13321-13349.

Wolf, T., McGregor, G.R., 2013. The development of a heat wave vulnerability index for London, United Kingdom. Weather and Climate Extremes 1, 59-68.

Wolf, T., McGregor, G.R., Analitis, A., 2014. Performance assessment of a heat vulnerability index for greater London, United Kingdom. Weather, Climate, and Society 6, 32-46.

3.9 Climatological risk: droughts

AghaKouchak, A., 2014. A baseline probabilistic drought forecasting framework using standardized soil moisture index: application to the 2012 United States drought. Hydrology and Earth System Sciences 18, 2485-2492.

Agier, L., Deroubaix, A., Martiny, N., Yaka, P, Djibo A, Broutin H., 2012. Seasonality of meningitis in Africa and climate forcing aerosols stand out. Journal of the Royal Society Interface 10,814-824.

Aitsi-Selmi, A., Egawa, S., Sasaki, H., Wannous, C., Murray, V., 2015. The Sendai Framework for Disaster Risk Reduction: Renewing the Global Commitment to People's Resilience, Health, and Well-being. International Journal of Disaster Risk Science 6, 164-176.

Bachmair, S., Kohn, I and Stahl, K., 2015. Exploring the link between drought indicators and impacts. Natural Hazards and Earth System Sciences 15, 1381–1397.

Bachmair, S., Stahl, K., Collins, K., Hannaford, J., Acreman, M., Svoboda, M., Knutson, C., Smith, K., Wall, N., Fuchs, B., Crossman, N., Overton, I., 2016. Drought indicators revisited: the need for a wider consideration of environment and society. Wiley Interdisciplinary Reviews: Water 3, 516–536.

Bailey, R., 2013. Managing Famine Risk. Linking Early Warning to Early Action. A Chatham House Report.

Below, R., Grover-Kopec, E. Dilley, M., 2007. Documenting Drought-Related Disasters: A Global Reassessment. Journal of Environment & Development 16, 328-344.

Black, R.E., Allen, L.H., Bhutta, Z.A., Caulfield, L.E., De Onis, M., Ezzati, M., Mathers, C., Rivera, J., 2008. Maternal and child undernutrition: global and regional exposures and health consequences 371(9608), 243–260.

Blaikie, P., Cannon, T., Davis, I. Wisner, B., 1994. At risk: natural hazards, people's vulnerability and disasters. Routledge, Abingdon.

Brandley, M., Shakespeare, R., Ruwende, A., Woolhouse ME, Mason E, Munatsi A., 1996. Epidemiological features of epidemic cholera (El Tor) in Zimbabwe. Transactions of the Royal Society of Tropical Medicine and Hygiene 90, 378-382.

Brown L., Medlock, J. Murray V., 2014. Impact of drought on vector-borne diseases — how does one manage the risk?. Public Health, 128: 29-37.

Burr, M. L., Davis, A. R., Zbijowski, A. G., 1978. Diarrhea and the drought. Public Health 92, 86-87.

Blauhut, V., Gudmundsson, L., Stahl, K. 2015. Towards pan-European drought risk maps: quantifying the link between drought

indices and reported drought impacts. Environmental Research Letters 10, 014008.

- Blauhut, V., Stahl, K., Stagge, J. H., Tallaksen, L. M., De Stefano, L., Vogt, J., 2016. Estimating drought risk across Europe from reported drought impacts, drought indices, and vulnerability factors. Hydrology and Earth System Sciences, 20, 2779-2800.
- Brooks, N., Adger, W.N., Kelly, P.M., 2005. The determinants of vulnerability and adaptive capacity at the national level and the implications for adaptation. Global Environmental Change 15, 151–163.
- Cammalleri, C. Micale, F., Vogt, J., 2016. A novel soil-moisture-based drought severity index (DSI) combining water defcit magnitude and frequency. Hydrological Processes 30, 289-301.
- Campbell-Lendrum, D., Corvalan, C. F., Prüss-Ustün, A., 2003. How much disease could climate change cause?. In: McMichael, A.J., Campbell-Lendrum, D. H., Corvalán, C. F., et al. (eds), 2003. Climate change and human health — risks and response, The World Health Organization, Geneva, 133-158.
- Cardona, O., van Aalst, M., Birkmann, J., Fordham, M., McGregor, G., Perez, R., Pulwarty, R., Schipper, E., Sinh, B., 2012. Determinants of risk: exposure and vulnerability. In: Field, C., Barros, V., Stocker, T., Qin, D., Dokken, D., Ebi, K., Mastrandrea, M., Mach, K., Plattner, G.K., Allen, S., Tignor, M., Midgley, P. (eds.), 2012. Managing the Risks of Extreme Events and Disasters to Advance Climate Change Adaptation. Cambridge University Press, Cambridge, 65–108.
- Carnie, T.L., Berry, H.L., Blinkhorn, S.A., Hart, C.R., 2011. In their own words: young people's mental health in drought-affected rural and remote New South Wales. Australian Journal of Rural Health 19, 244-248.
- Carrão, H., Naumann, G., Barbosa, P., 2016. Mapping global patterns of drought risk: An empirical framework based on sub-national estimates of hazard, exposure and vulnerability. Global Environmental Change 39, 108-124.

Chase, J., Knight, T., 2003. Drought-induced mosquito outbreaks in wetlands. Ecology Letters 6,1017-24.

- EM-DAT, 2009. The International Disaster Database. Centre for Research on the Epidemiology of Disasters (CRED). http://www. emdat.be/database, [accessed 12 April, 2017].
- De Longueville, F., Ozer, P., Doumbia, S., Henry, S., 2013. Desert dust impacts on human health: an alarming worldwide reality and need for studies in West Africa. International Journal of Biometeorology 57, 1-19.
- Di Mauro, M., 2014. Quantifying risk before disasters occur: hazard information for probabilistic risk assessment. WMO Bulletin 63, 36-41.
- Döll, P., Fiedler, K., Zhang, J., 2009. Global-scale analysis of river flow alterations due to water withdrawals and reservoirs. Hydrology and Earth System Sciences 13, 2413–2432.
- Dracup, J.A., Lee, K.S., Paulson Jr., E.G., 1980. On the definition of droughts. Water Resources Research 16, 297–302.
- Dutra, E., Di Giuseppe, F., Wetterhall, F., Pappenberger, F., 2013. Seasonal forecasts of droughts in African basins using the Standardized Precipitation Index. Hydrology and Earth System Sciences 17, 2359–2373.
- Dutra, E., Pozzi, W., Wetterhall, F., Di Giuseppe, F., Magnusson, L., Naumann, G., Barbosa, P., Vogt, J., Pappenberger, F., 2014. Global meteorological drought Part 2: Seasonal forecasts. Hydrology and Earth System Sciences 18, 2669–2678.
- EDO, 2017. European Drought Observatory. European Commission. http://edo.jrc.ec.europa.eu/edov2/php/index.php?id=1000, [accessed 12 April, 2017].
- Effler, E., Isaacson, M., Arntzen, L., Heenan, R., Canter, P., Barrett, T., Lee, L., Mambo, C., Levine, W., Zaidi, A., Griffin, P.M., 2001. Factors contributing to the emergence of Escherichia coli 0157 in Africa. Emerg Infect Dis, 7, 812-819.

Eshel, G., Cane, M.A., Farrell, B. F., 2000. Forecasting eastern Mediterranean droughts. Monthly Weather Review, 128, 3618–3630.

EC, 2007. Water Scarcity and Droughts Second Interim report.

- EEA, 2010. Mapping the impacts of natural hazards and technological accidents in Europe. An overview of the last decade., Technical report No 13/2010, European Environmental Agency Copenhagen, 144. www.eea.europa.eu/publications/mapping-the-impacts-of-natural, [accessed 12 April, 2017].
- Feyen, L., Dankers, R., 2009. Impact of global warming on streamflow drought in Europe. Journal of Geophysical Research: Atmospheres 114(D17),116.
- Fleig, A. K., Tallaksen, L. M., Hisdal, H., Hannah, D. M., 2011. Regional hydrological drought in north-western Europe: Linking a new regional drought area index with weather types. Hydrological Processes, 25,1163–1179.
- Forzieri, G., Feyen, L., Rojas, R., Flörke, M., Wimmer, F., Bianchi, A., 2014. Ensemble projections of future streamflow droughts in Europe. Hydrology and Earth System Sciences 18,85–108.
- Forzieri, G., Feyen, L., Russo, S., Vousdoukas, M., Alfieri, L., Outten, S., Migliavacca, M., Bianchi, A., Rojas, R., Cid, A., 2016. Multi-hazard assessment in Europe under climate change. Climate Change 137,105–119.
- Friel, S., Berry, H., Dinh, H., O'Brien, L., Walls, H.L., 2014. The impact of drought on the association between food security and mental health in a national representative Australian sample. BMC Public Health 14,1102.
- Garcia-Pando, C.P., Stanton, M.C., Diggle, P.J., Trzaska, S., Miller, R.L., Perlwitz, J.P., Baldasano, J.M., Cuevas, E., Ceccato, P., Yaka, P., Thomson, M.C., 2014. Soil dust aerosols and wind as predictors of seasonal meningitis incidence in Niger. Environmental Health Perspectives 122, 679-686.
- Gbetibouo, G.A., Ringler, C., 2009. Mapping South African farming sector vulnerability to climate change and variability: a subnational assessment. International Food Policy Research Institute, discussion paper 00885.
- GDO, 2017. Global Drought Observatory. European Commission. http://edo.jrc.ec.europa.eu/gdo/php/index.php?id=2001, [accessed 12 April, 2017].
- GSA, 2007. Managing drought: a roadmap for change in the United States. Geological Society of America. A conference report from Managing Drought and Water Scarcity in Vulnerable Environments—Creating a Roadmap for Change in the United States, Longmont, CO, September 18-20, 2006 https://www.cpaess.ucar.edu/sites/default/files/meetings/2016/documents/roadmap. pdf, [accessed 12 April, 2017].
- Gitau, R., Makasa, M., Kasonk, L., Sinkala, M., Chintu, C., Tomkins, A., Fiteau, S., 2005. Maternal mocronutrient status and decreased growth of Zambian infants born during and after the maize price increases resulting from African drought of 2001-2002. Public Health Nutrition 8,837-843.
- Government Office for Science, 2012. Foresight reducing risks of future disasters: priorities for decision makers. Final Project Report, London.

González-Tánago, I. G., Urquijo, J., Blauhut, V., Villarroya, F., De Stefano, L., 2016. Learning from experience: a systematic review of assessments of vulnerability to drought. Natural Hazards 80, 951-973.

Griffin, D.W., 2007. Atmospheric movement of microorganisms in clouds of desert dust and implications for human health. Clinical Microbiology Review 20,459-477.

Gudmundsson, L., Rego, F.C., Rocha, M., Seneviratne, S.I., 2014. Predicting above normal wildfire activity in southern Europe as a function of meteorological drought. Environmental Research Letters 9, 084008.

Gudmundsson, L., Seneviratne, S.I., 2015. European drought trends. IAHS, 369, 75-79.

Güneralp, B., Güneralp, I., Liu, Y., 2015. Changing global patterns of urban exposure to flood and drought hazards. Global Environmental Change 31, 217–225.

Hanigan, J.C., Butler, C.D., Kolin, P.N., Hutchinson, M.F., 2012. Suicide and drought in New South Wales, Australia, 1970-2007. Proceedings of the National Academy of Sciences 109, 13950-13955.

Hannaford, J., Buys, G., Stahl, K., Tallaksen, L.M., 2013. The influence of decadal-scale variability on trends in long European streamflow records. Hydrology and Earth System Sciences 17, 2717–2733.

Hamill, T. M., Brennan, M. J., Brown, B., DeMaria, M., Rappaport, E. N., Toth, Z., 2012. NOAA's future ensemble-based hurricane forecast products. Bulletin of the American Meteorological Society 93, 209-220.

Hao, Z., AghaKouchak, A., Nakhjiri, N., Farahmand, A., 2014. Global integrated drought monitoring and prediction system. Scientific Data 1, 140001.

- Hayes, M.J., Svoboda, M.D., Wardlow, B., Anderson, M.C., Kogan, F., 2012. Drought monitoring: Historical and current perspectives. In: Wardlow, B.D, Anderson, M.C. and Verdin, J.P., (eds), Remote Sensing for Drought: Innovative Monitoring Approaches. Boca Raton, FL: CRC Press, Taylor and Francis Group, 1-19.
- Haylock, M.R., Hofstra, N., Klein Tank, A.M.G., Klok, E.J., Jones, P.D., New, M., 2008. A European daily high-resolution gridded data set of surface temperature and precipitation for 1950–2006. Journal of Geophysical Research: Atmospheres (1984–2012), 113(D20).
- HELIX (2016), Deliverable 4.5: Provision of impact simulations based on the new AGCM time-slice simulations for 3 SWLs. FP7 Project: 603864 HELIX.

Hillier, D., Dempsey, B., 2012. A dangerous delay: the cost of late response to early warnings in the 2011 drought in the Horn of Africa. Oxfam Policy and Practice: Agriculture, Food and Land, 12(1), 1-34.

Hisdal, H., Tallaksen, L.M., Clausen, B., Peters, E., Gustard, G., 2004. Hydrological Drought Characteristics. In: Tallaksen, L.M., Van Lanen, H.A.J. (eds.), 2004. Hydrological Drought. Processes and Estimation Methods for Streamflow and Groundwater. Development in Water Science, 48, Elsevier Science B.V., 139-198.

Hoerling, M., Eischeid, J., Perlwitz, J., Quan, X., Zhang, T., Pegion, P., 2012. On the increased frequency of Mediterranean drought. Journal of Climate, 25(6), 2146-2161.

IPCC, 2012. Managing the Risks of Extreme Events and Disasters to Advance Climate Change Adaptation: Special Report of the Intergovernmental Panel on Climate Change. Cambridge University Press, Cambridge.

- IPCC, 2012: Summary for Policymakers. In: Managing the Risks of Extreme Events and Disasters to Advance Climate Change Adaptation. In:Field, C.B., Barros, V., Stocker, T.F., Qin, D., Dokken, D.J., Ebi, K.L., Mastrandrea, M.D., Mach, K.J., Plattner, G.-K., Allen, S.K., Tignor, M., Midgley P.M. (eds.). A Special Report of Working Groups I and II of the Intergovernmental Panel on Climate Change. Cambridge University Press, Cambridge, UK, and New York, NY, USA, 1-19.
- Jacob, D., Petersen, J., Eggert, B., and other authors, 2014. EURO-CORDEX: new high-resolution climate change projections for European impact research. Regional Environmental Change, 14(2), 563-578.

Kämäri, J., Bärlund, I., Kok, K., 2011. Development of water scenarios for Europe — Preface. Journal of Water and Climate Change 2, 85-86.

Kilpatrick, A.M. and Randolph, S.E., 2012. Drivers, dynamics, and control of emerging vector-borne zoonotic diseases. Lancet., 380, 1946-1955.

Kim, H., Park, J., Yoo, J., Kim, T.W., 2015. Assessment of drought hazard, vulnerability, and risk: a case study for administrative districts in South Korea. Journal of Hydro-Environment Research, 9, 28-35.

Kim, T.-W. and Valdés, J.B., 2003. Nonlinear model for drought forecasting based on a conjunction of wavelet transforms and neural networks. Journal of Hydrological Engineering 8, 319-328.

Kingston, D. G., Fleig, A.K., Tallaksen, L.M., Hannah, D.M., 2013. Ocean–Atmosphere Forcing of Summer Streamflow Drought in Great Britain. Journal of Hydrometeorology, 331-344.

Lavaysse, C., Vogt, J., Pappenberger, F., 2015. Early warning of drought in Europe using the monthly ensemble system from ECMWF. Hydrology and Earth System Sciences 19, 3273-3286.

Lavaysse, C., Toreti, A. and Vogt, J., 2017.0n the use of atmospherical predictors to forecast meteorological droughts over Europe. . Submitted to Journal of Applied Meteorology and Climatology.

Lehner, B., Döll, P., Alcamo, J, et al., 2006. Estimating the Impact of Global Change on Flood and Drought Risks in Europe: A Continental, Integrated Analysis. Climate Change 75, 273-299.

- McEvoy, D., Huntington, J., Hobbins, M.T., Wood, A., Morton, C., Anderson, M., Hain, C., Verdin, J., 2016. The Evaporative Demand Drought Index: Part II — CONUS-wide assessment against common drought indicators. Journal of Hydrometeorology 17, 1763-1779.
- McKee, T.B., Doesken, N.J., Kleist, J., 1993. The relationship of drought frequency and duration to time scale. Proceedings of the 8th Confernce on Applied Climatology, Anaheim, California,17-22 January 1993, Boston, American Meteorological Society, 79-184.

Mendicino, G., Senatore, A., Versace, P., 2008. A Groundwater Resource Index (GRI) for drought monitoring and forecasting in a Mediterranean climate. Journal of Hydrology 357.3, 282-302.

Meyer, V., Becker, N., Markantonis, V., Schwarze, R., van den Bergh, J. C. J. M., Bouwer, L. M., Bubeck, P., Ciavola, P., Genovese, E., Green, C., Hallegatte, S., Kreibich, H., Lequeux, Q., Logar, I., Papyrakis, E., Pfurtscheller, C., Poussin, J., Przyluski, V., Thieken, A. H., Viavattene, C., 2013. Assessing the costs of natural hazards – state of the art and knowledge gaps. Natural Hazards and Earth System Sciences, 13(5), 1351-1373.

Mishra, A., Desai, V.,Singh, V., 2007. Drought forecasting using a hybrid stochastic and neural network model. Journal of Hydrologic Engineering 12, 626-638.

Molteni, F., Stockdale, T., Balmaseda, M., Balsamo, G., Buizza, R., Ferranti, L., Magnusson, L., Mogensen, K., Palmer, T., Vitart, F., 2011. The new ECMWF seasonal forecast system (System 4). European Centre for Medium-Range Weather Forecasts, Reading, UK.

Naumann, G., Barbosa, P., Garrote, L., Iglesias, A., Vogt, J., 2014. Exploring drought vulnerability in Africa: an indicator based analysis to be used in early warning systems. Hydrology and Earth System Sciences 18, 1591-1604.

Naumann, G., Spinoni, J., Vogt, J., Barbosa, P., 2015. Assessment of drought damages and their uncertainties in Europe. Environmental Research Letters, 10, 124013.

Naumann, G., Feyen, L., Alfieri, L., Carrão, H., Barbosa, P., Vogt, J.V., 2017, Estimation of Global Drought Losses under High Levels of Warming (in preparation).

NOAA, 2017. North American Drought Monitor. http://www.ncdc.noaa.gov/nadm.html, [accessed 12 April, 2017].

OECD/JRC, 2008. Handbook on Constructing Composite Indicators. Methodology and User Guide. Social Policies and Data Series OECD, Paris.

Orlowsky, B., Seneviratne, S.I., 2013. Elusive drought: uncertainty in observed trends and short- and long-term CMIP5 projections. Hydrology and Earth System Sciences, 17, 1765-1781.

Pachauri, R. K., Meyer, L.A., 2014. Climate Change 2014, Synthesis Report. IPCC, Geneva. https://www.ipcc.ch/pdf/assessment-report/ar5/syr/SYR_AR5_FINAL_full.pdf, [accessed 12 April, 2017].

Polain, J.D., Berry, H. L., Hoskin, J. O., 2011. Rapid change, climate adversity and the text 'big-dry' older farmers' mental health. Australian Journal of Rural Health 19,239-243.

Palmer, W. C., 1965. Meteorological drought. Deptartment of Commerce, Washington, D.C. Research Paper 45, 58.

Peduzzi, P., Dao, H., Herold, C., Mouton, F., 2009. Assessing global exposure and vulnerability towards natural hazards: the Disaster Risk Index. Natural Hazards and Earth System Sciences, 9, 1149-1159.

- Prudhomme, C., Giuntoli, I., Robinson, E. L., Clark, D. B., Arnell, N. W., Dankers, R., Fekete, B. M., Franssen, W., Gerten, D., Gosling, S. N., Hagemann, S., Hannah, D. M., Kim, H., Masaki, Y., Satoh, Y., Stacke, T., Wada, Y., Wisser, D., 2014. Hydrological droughts in the 21st century, hotspots and uncertainties from a global multimodel ensemble experiment. Proceedings of the National Academy of Sciences 111, 3262–3267.
- Pulwarty, R., Sivakumar, M., 2014. Information systems in a changing climate: Early warnings and drought risk management. Weather and Climate Extremes 3, 14-21.
- Pulwarty, R., Verdin, J., 2013. Crafting early warning systems. in Birkmann, J. (ed.) Measuring Vulnerability to Natural Hazards: Towards Disaster Resilient Societies. UNU Press, Tokyo.

Richardson, D., Bidlot, J., Ferranti, L., Haiden, T., Hewson, T., Janousek, M., Prates, F., Vitart, F., 2013. Evaluation of ECMWF forecasts, including 2012–2013 upgrades. Tech. report, ECMWF Technical Memo, Reading, UK, 2013.

Roudier, P., Andersson, J. C. M., Donnelly, C., et al., 2015. Projections of future floods and hydrological droughts in Europe under a +2 °C global warming. Climate Change 135341-355.

Sepulcre-Canto, G., Horion, S., Singleton, A., Carrao, H., Vogt, J., 2012. Development of a Combined Drought Indicator to detect agricultural drought in Europe. Natural Hazards and Earth System Sciences 12, 3519-3531.

Sena, A., Barcellos, C., Freita, C, Corvalan, C., 2014. Managing the health impacts of drought in Brazil. International Journal of Environmental Research and Public Health 1110737-10751.

Sheffield, J., Wood, E. F, 2008. Global trends and variability in soil moisture and drought characteristics, 1950–2000, from observation-driven simulations of the terrestrial hydrologic cycle. Journal of Climate 21, 432-458.

Sheffield J., Wood, E. F., Roderick, M. L., 2012. Little change in global drought over the past 60 years. Nature, 491, 435-440.

Shaman, J., Day, J.F., Stieglity, M., 2005. Drought induced amplification and epidemic transmission of West Nile virus in southern Florida. Journal of Medical Entomology 42134-141.

Singh, M.B., Fotedar, R., Lakshminarayana, J., Anand, P. K., 2006. Studies on the nutritional status of children agend 0-5 years in a drought-affected desert area of western Rajasthan, India. Public Health Nutr 9,961-967.

Singh, M.B., Fotedar, R., Lakshminarayana, J., Anand, P.K., 2006. Childhood illnesses and malnutrition in under five children in drought affected desert area of western Rajasthan, India. Journal of Communicable Diseases, 38, 88-96.

Smoyer-Tomic, K., Klaver, J., Soskolne, C., Spady, D. (2004), Health consequences of drought on the Canadian Prairies. Ecohealth 1, (2), 144-154.

Spinoni, J., Naumann, G., Carrao, H., Barbosa, P., Vogt, J., 2014. World drought frequency, duration, and severity for 1951 -2010. International Journal of Climatology 34, 2792-2804.

Spinoni, J., Naumann, G., Vogt, J., Barbosa, P., 2015. European drought climatologies and trends based on a multi-indicator approach. Global and Planetary Change 127, 50-57.

Spinoni, J., Naumann, G., Vogt, J., 2015. Spatial patterns of European droughts under a moderate emission scenario. Advances in Science and Research 12, 179-186.

Spinoni, J., Vogt, J., Naumann, G. and Dosio, A. (2016a), Will drought events be more frequent and severe in Europe? (submitted)

Spinoni, J., Naumann, G., Vogt, J., Barbosa, P., 2016. Meteorological droughts in Europe. Events and impacts, past trends and future projections. Publications Office of the European Union, Luxembourg, EUR 27748 EN.

Spinoni, J., Naumann, G., Vogt, J., 2017. Pan-European seasonal trends and recent changes of drought frequency and severity. Global and Planetary Change 148, 113-130.

Stanke, C., Kerac, M., Prudhomme, C., Medlock J, Murray V., 2013. Health effects of droughts: a systematic review of the evidence. PLoS Currents, 5.

Stagge, J. H., Kohn, I., Tallaksen, L. M., Stahl, K., 2015. Modeling drought impact occurrence based on meteorological drought indices in Europe. Journal of Hydrology 530, 37-50.

Stagge, J.H., Rizzi, J., Tallaksen, L.M., Stahl, K., 2015. Future meteorological drought projections of regional climate. DROUGHT-R&S-PI Technical Report, 25. http://www.eu-drought.org/technicalreports, [accessed 12 April, 2017]. Stagge, J.H., Kingston, D., Tallaksen, L.M., Hannah, D., 2016. Diverging trends between meteorological drought indices (SPI and SPEI). Geophysical Research Abstracts 18, EGU2016-10703-1.

Stahl, K., Hisdal, H., Hannaford, J., Tallaksen, L.M., Van Lanen, H.A.J., Sauquet, E., Demuth, S., Fendeková, M., Jódar, J., 2010. Streamflow trends in Europe: evidence from a dataset of near-natural catchments. Hydrology and Earth System Sciences 14, 2376-2382.

Stahl, K., Tallaksen, L.M., Hannaford, J. and van Lanen, H.A.J., 2012. Filling the white space on maps of European runoff trends: estimates from a multi-model ensemble. Hydrology and Earth System Sciences 16, 2035-2047.

- Stahl, K., Kohn, I., Blauhut, V., Urquijo, J., De Stefano, L., Acacio, V., Dias, S., Stagge, J.H., Tallaksen, L.M., Kampragou, E., Van Loon, A.F., Barker, L.J., Melsen, L.A., Bifulco, C., Musolino, D., de Carli, A., Massarutto, A., Assimacopoulos, D., Van Lanen, H.A.J., 2016. Impacts of European drought events: insights from an international database of text-based reports. Natural Hazards and Earth System Sciences 16, 801-819.
- Svoboda, M., LeComte, D., Hayes, M., Heim, R., Gleason, K., Angel, J., Rippey, B., Tinker, R., Palecki, M., Stooksbury, D., Miskus, D., Stephens, S., 2002. The Drought Monitor. Bulletin of the American Meteorological Society 83(8),1181-1190.

Tallaksen, L. M. and Van Lanen, H. A. J., 2004. Hydrological Drought. Processes and Estimation Methods for Streamflow and Groundwater, Developments in Water Science. Elsevier Science B.V., Amsterdam.

- Trenberth, K.E., Dai, A., van der Schrier, G., Jones, P.D., Barichivich, J., Briffa, K.R., Sheffield, J., 2014. Global warming and changes in drought. Nature Climate Change 4.
- Touma, D., Ashfaq, M., Nayak, M.A., Kao, S.-C., Diffenbaugh, N.S., 2015. A multi-model and multi-index evaluation of drought characteristics in the 21st century. Journal of Hydrology 526, 274-286.
- UNCDD, FAO, WMO, 2013. High Level Meeting on National Drought Policy (HMNDP) Policy Document: National Drought Management Policy. http://www.droughtmanagement.info/literature/WMO_HMNDP_policy_document_2012.pdf, [accessed 12 April, 2017].
- UNCCD, 2016. Windhoek Declaration For Enhancing Resilience to Drought in Africa, Bon, Germany. http://www.unccd.int/Documents/ Windhoek%20Declaration%20Final%20Adopted%20by%20the%20ADC%20of%2015-19%20August%202016.pdf, [accessed 12 April, 2017].

UNISDR, 2006. Global Survey of Early Warning Systems. United Nations International Strategy for Disaster Reduction Geneva.

UNISDR GAR, 2011. Drought risks. In: Global Assessment Report on Revealing risk, redefining development. Information Press, Oxford, 53-69

- UNODRR, United Nations Office for Disaster Risk Reduction, 2015. Proposed Updated Terminology on Disaster Risk Reduction: A Technical Review. http://www.preventionweb.net/files/45462_backgoundpaperonterminologyaugust20.pdf, [accessed 12 April, 2017].
- Van Loon, A.F., Van Lanen, H.A.J., 2012. A process-based typology of hydrological drought. Hydrology and Earth System Sciences 16, 1915-1946.

Van Loon, A. F., Tijdeman, E., Wanders, N., Van Lanen, H. A. J., Teuling, A. J., Uijlenhoet, R., 2014. Seasonality Controls Climate-Dependency of Drought Propagation. Journal of Geophysical Research: Atmospheres 119, 4640-4656.

Van Loon, A.F., 2015. Hydrological drought explained. WIREs Water 2(4), 359-392.

Van Loon, A. F., Gleeson, T., Clark, J., Van Dijk, A.I.J.M., Stahl, K., Hannaford, J., Di Baldassarre, G., Teuling, A.J., Tallaksen, L.M., Uijlenhoet, R., Hannah, D.M., Sheffield, J., Svoboda, M., Verbeiren, B., Wagener, T., Rangecroft, S., Wanders, N., Van Lanen, H.A.J., 2016. Drought in the anthropocene. Nature Geoscience 9, 89-91.

Vicente-Serrano, S. M., Beguería, S., López-Moreno, J. I., 2010. A multi-scalar drought index sensitive to global warming: the Standardized Precipitation Evapotranspiration Index — SPEI. Journal of Climate 23(7), 1696-1718.

Vitart, F., 2004. Monthly forecasting at ECMWF. Monthly Weather Review 132, 2761-2779.

- Vitart, F., 2014. Evolution of ECMWF sub-seasonal forecast skill scores. Quarterly Journal of the Royal Meteorological Society, Part B 114, 1889-1899.
- Vogt, J. V., Somma, F., (eds), 2000. Drought and Drought Mitigation in Europe Advances in Natural and Technological Hazards Research 14, Kluwer Academic Publishers, Dordrecht, Boston, London.

Vörösmarty, C.J., Green, P., Salisbury. J., Lammers R.B., 2000. Global water resources: vulnerability from climate change and population growth. Science 289, 284-288.

Wada, Y., van Beek, L.P.H, Wanders, N., Bierkens, M.F.P, 2013. Human water consumption intensifies hydrological drought worldwide. Environmental Research Letters 8, 34036.

- Wanders, N., Van Lanen, H.A.J., 2015. Future discharge drought across climate regions around the world modelled with a synthetic hydrological modelling approach forced by three General Circulation Models. Natural Hazards and Earth System Sciences, 15, 487-504.
- Wanders, N., Wada, Y., Van Lanen, H.A.J., 2015. Global hydrological droughts in the 21st century under a changing hydrological regime. Earth System Dynamics 6, 1-15.

Wang, G., Minnis, R.B., Belant, J.L, Wax, C.L., 2010. Dry weather induces outbreaks of Human West Nile Virus infections. BMC Infectious Diseases10, 38.

Weisheimer, A., Palmer, T., 2014. On the reliability of seasonal climate forecasts. Journal of the Royal Society Interface 11.

Wilhite D. A., 2002. Combating drought through preparedness. Natural Resources Forum 26(4), 275-285.

Wilhite D.A. Ed., 2005. Drought and Water Crises: Science, Technology, and Management Issues. Taylor and Francis, Boca Raton, 406, CRC Press 2005.

Wilhite, D. A., Glantz, M. H., 1985. Understanding the drought phenomenon. The role of definitions. Water International 10, 111-120.

Wilhite, D.A., Botterill, L. and Monnik, K., 2005a. National Drought Policy: Lessons Learned from Australia, South Africa, and the United States. In: Wilhite, D. (ed.). Drought and water crises: science, technology, and management issues, CRC Press, 137-172.

Wilhite, D.A. and Buchanan-Smith, M., 2005. Drought as hazard: understanding the natural and social. In: Wilhite, D. (Ed.),2005. Drought and water crises: science, technology, and management issues, CRC Press, 3-29.

Wilhite, D.A., Hayes, M.J.,Knutson, C.L., 2005b. Drought preparedness planning: building institutional capacity. In: Wilhite, D. (ed.),2005. Drought and water crises: science, technology, and management issues, CRC Press, 93-121.

Wilhite, D.A. and Pulwarty, R.S., 2005. Drought and Water Crises: Lessons Learned and the Road Ahead. In: Wilhite, D. (Ed.),2005. Drought and water crises: science, technology, and management issues, CRC Press, 389-398.

Wilhite, D.A., Sivakumar M.V.K., Pulwarty, R., 2014. Managing drought risk in a changing climate: The role of national drought policy. Weather and Climate Extremes 3, 4-13.

Winsemius, H.C., Dutra, E., Engelbrecht, F.A., Archer Van Garderen, E., Wetterhall, F., Pappenberger, F., Werner, M.G.F., 2014. The potential value of seasonal forecasts in a changing climate in southern Africa. Hydrology and Earth System Sciences 18, 1525-1538.

Winsemius, H.C., Jongman, B., Veldkamp, T.I.E., Hallegatte, S., Bangalore, M., Ward, P.J., 2015. Disaster risk, climate change, and poverty: assessing the global exposure of poor people to floods and droughts. Policy Research working paper; no. WPS 7480. World Bank Group, Washington, D.C. http://documents.worldbank.org/curated/en/965831468189531165/Disaster-risk-climatechange-and-poverty-assessing-the-global-exposure-of-poor-people-to-floods-and-droughts, [accessed 12 April, 2017].

WHO, 1985. Health conditions in the Ethiopia drought emergency. World Health Organization, Geneva.

WHO and WMO, 2012. Atlas of health and climate. World Health Organization and World Meteorological Organization, Geneva.

WHO, 2015. Meningococcal meningitis. World Health Organization. Fact sheet. http://www.who.int/mediacentre/factsheets/fs141/ en/, [accessed 12 April, 2017].

WHO, n.d. Drought - technical hazard sheet. World Health Organization. http://www.who.int/hac/techguidance/ems/drought/en/, [accessed 12 April, 2017].

- WMO, 2006. Drought monitoring and early warning: Concepts, progress and future challenges. World Meteorological Organization WMO-No 1006, Geneva.
- WMO, 2012. Standardized Precipitation Index User Guide. In: Svoboda, M., Hayes, M. and Wood (eds), 2012. World Meteorological Organization Report. WMO-No 1090, Geneva.
- WHO and GWP, 2014. National Drought Management Policy Guidelines; A Template for Action. (D.A. Wilhite) Integrated Drought Management Programme (IDMP) Tools and Guidelines Series 1. World Meteorological Organization WMO, Geneva, Switzerland and Global Water Partnership GWP, Stockholm, Sweden.
- WHO and GWP, 2016. Handbook of Drought Indicators and Indices. (M. Svoboda and B.A. Fuchs), Integrated Drought Management Programme (IDMP), Integrated Drought Management Tools and Guidelines Series 2. World Meteorological Organization WMO, Geneva, Switzerland and Global Water Partnership GWP, Stockholm, Sweden.
- Wood, E.F., Schubert, S.D., Wood, A.W., Peters-Lidard, C.D., MO, K.C., Mariotti, A., Pulwarty, R.S., 2015. Prospects for Advancing our Drought Understanding, Monitoring and Forecasting. Journal of Hydrometeorology, 16, 1636-1657.
- World Economic Forum (2015), Global Risks 2015. 10th Edition. Insight Report, Geneva, 65. www.weforum.org.
- World Water Assessment Programme, 2016. Water and Jobs. United Nations World Water Development Report 2016. United Nations World Water Assessment Programme, UNESCO, Paris.
- Yevjevich, V., 1967. An objective approach to definition and investigations of continental hydrologic droughts. Hydrology Papers 23, Colorado State University, Fort Collins, USA.

Case Study Jucar

- Andreu, J. and Solera, A., 2006. Methodology for the analysis of drought mitigation measures in water resources systems. In: Andreu, J., Rossi, G., Vagliasindi, F. and Vela, A. (eds),2006. Drought Management and Planning for Water Resources, 1st ed., CRC Press, Boca Raton, FL, 133-168.
- Andreu, J., Capilla, J. and Sanchís, E., 1996. AQUATOOL, a generalized decision-support system for water-resources planning and operational management. Journal of Hydrology, 177(3-4), 269-291.
- Andreu, J., Ferrer-Polo, J., Perez, M., Solera, A., Paredes-Arquiola, J., 2013. Drought planning and management in the Jucar River Basin, Spain. In: Schwabe, K. (ed.),2013. Drought in arid and semi-arid regions. 1st edn, Springer Science+Business Media, Dordrecht, 237-249.
- Andreu, J., Perez, M., Ferrer, J., Villalobos, A., Paredes, J., 2007. Drought Management Decision Support System by Means of Risk Analysis Models. In: Rossi, G., Vega, T. and Bonnacorso, B. (eds), 2007. Methods and Tools for Drought Analysis and Management. 1st edn, Springer, Dordrecht, 195-216.
- Andreu, J., Perez, M., Paredes, J., Solera, A., 2009. Participatory analysis of the Jucar-Vinalopo (Spain) water conflict using a Decision Support System. In: Anderssen, R.S., Braddock, R.D., Newham, L.T.H. (eds), 2009. 18th World IMACS Congress and MODSIM09 International Congress on Modelling and Simulation. 3230-3236. http://mssanz.org.au/modsim09/I3/andreu_b.pdf, [accessed 12 April, 2017].
- Estrela, T. and Vargas, E., 2012. Drought Management Plans in the European Union. The Case of Spain. Water Resource Management 26(6), 1537-1553.
- Kampragou, E., Assimacopoulos, D., De Stefano, L., Andreu, J., Musolino, D., Wolters, W., van Lanen, H.A.J., Rego, F., Seidl, I., 2015. Towards policy recommendations for future drought risk reduction. In: Andreu, J., Solera, A., Paredes-Arquiola, J., Haro-Monteagudo, D., van Lanen, H., (eds),2015. Drought: research and science-policy interfacing. 1st edn, CRC Press, 453-460.
- Ortega, T., Estrela, T. and Perez-Martin, M., 2015. The drought indicator system in the Jucar River Basin Authority. In: Andreu, J., Solera, A., Paredes-Arquiola, J., Haro-Monteagudo, D., van Lanen, H., (eds),2015. Drought: research and science-policy interfacing. 1st edn, CRC Press, 219-224.
- Schwabe, K., Albiac, J., Andreu, J., Ayers, J., Caiola, N., Hayman, P., Ibanez, C., 2013. Summaries and considerations, in: Schwabe, K., (ed.), Drought in arid and semi-arid regions. Springer, Dordrecht, 471-507.
- Urquijo, J., Pereira D., Dias, S., De Stefano, L., 2016. Methodology to assess drought management as applied to six European case studies. International Journal of Water Resources Development 33(2), 246-269.
- Wolters, W., Andreu, J., Assimacopoulos, D., Puma, F., Dias, S., Seidl, I., van Lanen, H.A.J., 2015. European experience with Science-Policy Interfacing to cope with drought. In: Andreu, J., Solera, A., Paredes-Arquiola, J., Haro-Monteagudo, D., van Lanen, H., (eds), 2015.

Drought: research and science-policy interfacing. 1st edn, CRC Press, 501-512.

Web Resources

African Drought Observatory (ADO). http://edo.jrc.ec.europa.eu/ado, [accessed 12 April, 2017].

- African Flood and Drought Monitor. http://stream.princeton.edu/AWCM/WEBPAGE/interface.php?locale=en, [accessed 12 April, 2017].
- DEWFORA (FP7 project), Improved Drought Early Warning and FORecasting to strengthen preparedness to droughts in Africa. https:// www.deltares.nl/en/projects/improved-drought-early-warning-forecasting-strengthen-prepareness-adaptation-droughts-africa-dewfora/, [accessed 12 April, 2017].
- Drought Monitor for South Eastern Europe (DMCSEE). http://www.dmcsee.org/en/drought_monitor/, [accessed 12 April, 2017]. DROUGHT-R&SPI (FP7 project), Fostering European Drought Research and Science-Policy Interfacing. http://www.eu-drought.org/
- [accessed 12 April, 2017]. EUROCLIMA, a regional cooperation programme between the European Union and Latin America on climate change. http://euroclima.org/en/ . [accessed 12 April, 2017].

European Drought Centre (EDC). http://europeandroughtcentre.com , [accessed 12 April, 2017].

European Drought Impact Report Inventory (EDII). http://www.geo.uio.no/edc/droughtdb , [accessed 12 April, 2017].

European Drought Observatory (EDO). http://edo.jrc.ec.europa.eu/, [accessed 12 April, 2017].

- Global Drought Information System (GDIS). https://www.drought.gov/gdm/content/welcome, [accessed 12 April, 2017]. Global Drought Observatory (GDO). http://edo.jrc.ec.europa.eu/gdo, [accessed 12 April, 2017].
- Integrated Drought Management Programme (IDMP). http://www.droughtmanagement.info, [accessed 12 April, 2017].
- Mexican Drought Monitor. http://smn.cna.gob.mx/es/climatologia/monitor-de-sequia/monitor-de-sequia-en-mexico, [accessed 12 April, 2017].
- North-American Drought Monitor. https://www.ncdc.noaa.gov/temp-and-precip/drought/nadm/, [accessed 12 April, 2017].
- PESETA, Projection of Economic impacts of climate change in Sectors of the European Union based on bottom-up Analysis. https:// ec.europa.eu/jrc/en/peseta, [accessed 12 April, 2017].

South and Central American Drought Observatory (SCADO). http://edo.jrc.ec.europa.eu/scado, [accessed 12 April, 2017].

- SPEI Global Drought Monitor. http://sac.csic.es/spei/map/maps.html, [accessed 12 April, 2017].
- Unesco EURO FRIEND-Water Low Flow and Drought Network. http://ne-friend.bafg.de, [accessed 12 April, 2017].

US Drought Impact Reporter. http://droughtreporter.unl.edu, [accessed 12 April, 2017].

US Drought Monitor (USDM). http://droughtmonitor.unl.edu/, [accessed 12 April, 2017].

3.10 Climatological risk: wildfires

SCION, 2009. Fire behavioiur app. https://www.scionresearch.com/research/forest-science/rural-fire-research/tools/fire-behaviour-smartphone-apps, [accessed 24 April, 2017].

NFPA, 2016 Firewise Communities Program. http://www.firewise.org/, [accessed 24 April, 2017].

- GOV.UK, n.d. LH1: Management of lowland heathlandhttps://www.gov.uk/countryside-stewardship-grants/management-of-lowland-heathland-lh1, [accessed 24 April, 2017].
- KWFW, 2014. Wildfire Threat Analysis (WTA):NERC-funded scoping project with Forestry Commission. http://www.kfwf.org.uk/_assets/documents/Wildfire_Threat_Analysis_post-project_report.pdf, [accessed 24 April, 2017].
- HM Tresaury, 2013. Orange book: management of risk principles and concepts. https://www.gov.uk/government/publications/ orange-book, [accessed 24 April, 2017].
- Cabinet Office, 2015. National Risk Register of Civil Emergencies. https://www.gov.uk/government/uploads/system/uploads/attachment_data/file/419549/20150331_2015-NRR-WA_Final.pdf, [accessed 24 April, 2017].
- BISE, n.d. The Biodiversity Information System for Europe. Natural Capital Accounting. http://biodiversity.europa.eu/maes/mapping-ecosystems/natural-capital-accounting, [accessed 24 April, 2017].
- AFIS (Advanced Fire Information System). https://southernafrica.afis.co.za/, [accessed 12 April, 2017].
- Aguilar, A. and Montiel, C., 2011. The challenge of applying governance and sustainable development to wildland fire management in Southern Europe. Journal of Forestry Research 22(4), 627-639.
- Aldunce, P., Beilin, R., Howden, M., Handmer, J., 2015. Resilience for disaster risk management in a changing climate: practitioner's frames and practices. Global Environmental Change 30, 1-11.
- Aldunce, P., Beilin, R., Handmer, J., Howden, M., 2016. Stakeholder participation in building resilience to disasters in a changing climate. Environmental Hazards 15 (1), 58-73.
- Amatulli, G., Camia, A. and San-Miguel-Ayanz, J., 2013. Estimating future burned areas under changing climate in the EU-Mediterranean countries. Science of the Total Environment 450-451, 209-222.

Barbero, R., Abatzoglou, J. T., Larkin, N. K., Kolden, C. A., Stocks, B., 2015. Climate change presents increased potential for very large fires in the contiguous United States. International Journal of Wildland Fire 24(7), 892-899.

- Beilin, R., Reid, K., 2015. It's not a 'thing' but a 'place': reconceptualising 'assets' in the context of fire risk landscape. International Journal of Wildland Fire, 24-1, 130-137.
- Birot, Y., 2009. Living with wildfires: What science can tell us A contribution to the science-policy dialogue. EFI Discussion paper 15, 86.
- Bowman, D. M. J. S., Panton, W., 1993. Decline of Callitris intratropica R. T. Baker & H. G. Smith in the Northern Territory: Implications for Pre- and Post-European Colonization Fire Regimes. Journal of Biogeography, 20(4), 373-381. doi:10.2307/2845586.

Bowman, D. M. J. S., Johnston, F.H., 2005. Wildfire Smoke, Fire Management, and Human Health. EcoHealth 2(1), pp. 76-80.

Bowman, D. M. J. S., Balch, J.K., Artaxo, P., Bond, W.J., Carlson, J.M., Cochrane, M.A., D'Antonio, C.M., Defries, T.S., Doyle, J.C., Harrison, S. P., Johnston, F.H., Keeley, J.E., Krwchuck, M.E., Kull, C.A., Marston, J.N., Moritz, M.A., Prentice, I.C., Roos, C.I., Scott, A.C., Swetnam,

T.W., Can der Werf, G.R., Pyne, S.J., 2009. Fire in the Earth system. Science, 24, 481-484.

- Bowman, D. M. J. S., Balch, J., Artaxo, P., Bond, W. J., Cochrane, M. A., D'Antonio, C. M., DeFries, R., Johnston, F. H., Keeley, J. E., Krawchuk, M. A., Kull, C. A., Mack, M., Moritz, M. A., Pyne, S., Roos, C. I., Scott, A. C., Sodhi, N. S., Swetnam, T. Wet al., 2011. The human dimension of fire regimes on earth. Journal of Biogeography 38(12), 2223-2236.
- Carvalho, A., Monteiro, A., Flannigan, M. D., Solman, S., Miranda, A. I. I., & Borrego, C., 2011. Forest fires in a changing climate and their impacts on air quality. Atmospheric Environment, 45(31), 5545-5553.
- Chas-Amil, M. L., Prestemon, J. P., McClean, C. J., Touza, J., 2015. Human-ignited wildfire patterns and responses to policy shifts. Applied Geography 56, 164-176.
- Chuvieco, E., Justice, C., 2010. Relations between human factors and global fire activity. In: Chuvieco, E., Li, J. and Yang, X., 2010. Advances in Earth Observation of Global Change. Springer Dordrecht, 187-200.
- Chuvieco, E., Martínez, S., Román, M. V., Hantson, Š., Pettinari, M. L., 2014. Integration of ecological and socioeconomic factors to assess global vulnerability to wildfire. Global Ecology and Biogeography 23(2), 245-258.
- Chuvieco, E., Yue, C., Heil, A., Mouillot, F., Alonso-Canas, I., Padilla, M., Pereira, J. M., Oom, D., Tansey, K., May 2016. A new global burned area product for climate assessment of fire impacts. Global Ecology and Biogeography 25 (5), 619-629. doi:10.1111/ geb.12440.
- Ciscar, J. C., Feyen, L., Soria, A., Lavalle, C., Perry, M., Raes, F., Nemry, F., Demirel, H., Rozsai, M., Dosio, A., Donatelli, M., Srivastava, A., Fumagalli, D., Zucchini, A., Shrestha, S., Ciaian, P., Himics, M., Van Doorslaer, B., Barrios, S., Ibáñez, N., Rojas, R., Bianchi, A., Dowling, P., Camia, A., Libertà, G., San-Miguel-Ayanz, J., de Rigo, D., Caudullo, G., Barredo, J. I., Paci, D., Pycroft, J., Saveyn, B., Van Regemorter, D., Revesz, T., Mubareka, S., Baranzelli, C., Rocha Gomes, C., Lung, T., Ibarreta, D., May 2013. Climate impacts in Europe: an integrated economic assessment. in: Impacts World 2013 International Conference on Climate Change Effects. Potsdam Institute for Climate Impact Research (PIK) e. V., pp. 87-96.
- Costa, P, Castellnou, M, Larrañaga, A, Miralles, M, Kraus, D., 2011. Prevention of Large Wildfires using the Fire Type concept. EU Fire Paradox Publication Barcelona, 83 pp.
- EM-DAT, 2009. The International Disaster Database. Centre for Research on the Epidemiology of Disasters (CRED). http://www. emdat.be/database, [accessed 12 April, 2017].
- Czaja, M., Cottrell, S. P., Jul., 2014. Integrating social science research into wildland fire management. Disaster Prevention and Management: An International Journal 23 (4), 381-394.
- DELFI, 1999. The DELFI vocabulary. Concerted action definition and creation of a common knowledge base for forest fires env4ct98-0735. http://www.fire.uni-freiburq.de/literature/delfi.htm, [accessed 24 April 2017].
- De Rigo, D., Bosco, C., San-Miguel-Ayanz, J., Houston Durrant, T., Barredo, J.I., Strona, G., Caudullo, G., Di Leo, M., Boca, R., 2016. Forest resources in Europe: an integrated perspective on ecosystem services, disturbances and threats. In: San-Miguel-Ayanz, J., de Rigo, D., Caudullo, G., Houston Durrant, T., Mauri, A. (Eds.), European Atlas of Forest Tree Species.

Dwyer E., Pereira, J.M. C., Gregorie, J.M., DaCamara, C.C. et al., 1999. Characterization of the spatio-temporal patterns of global fire activity using satellite imagery for the period April 1992 to March 1993. Journal of Biogeography 27, 57-69.

European Commission, Regulation No 2152/2003 of the European Parliament and of the Council of 17 November 2003 concerning monitoring of forests and environmental interactions in the Community (Forest Focus), OJ L 324, 11.12.2003, p. 1–8.

Eisenman, D., McCaffrey, S., Donatello, I., Marshal, G. 2015. An ecosystems and vulnerable populations perspective on solastalgia and psychological distress after a wildfire, EcoHealth 12, 602-610.

- FAO, 1986. Wildland fire management terminology. Forest Resources Development Branch, Forest Resources Division, Forest Department, p.282. http://www.fao.org/docrep/016/ap456t/ap456t/00.pdf , [accessed 12 April, 2017].
- FAO, 1998. FRA 2000 Terms and Definitions. FRA Working Paper 1, FAO Forestry Department. http://www.fao.org/forestry/fo/ /index. jsp, [accessed 12 April, 2017].
- FAO, 2006. Fire management: voluntary guidelines. Principles and strategic actions. Fire Management Working Paper 17. Rome. http://www.fao.org/docrep/009/j9255e/J9255E00.htm, [accessed 12 April, 2017]
- FAO, 2015. Global Forest Resources Assessment 2015 (Desk Reference). http://www.fao.org/3/a-i4808e.pdf, [accessed 12 April, 2017]
- Fernandes, P., 2016. On the socioeconomic drivers of municipal-level fire incidence in Portugal. Forest Policy and Economics, 62, 187-188.
- Finlay, S. E., Moffat, A., Gazzard, R., Baker, D., Murray, V., 2012. Health impacts of wildfires. PLoS Currents.
- FIREGLOBE (CGL 2008-01083), http://www.unizar.es/departamentos/geografia/html/ficha_proyecto.php?id=109&idmember=12, [accessed 12 April, 2017]
- Flannigan, M. D., Krawchuk, M. A., de Groot, W. J., Wotton, B. M. and Gowman, L. M., 2009. Implications of changing climate for global wildland fire. International Journal of Wildland Fire, 18, 483-507.
- FOREST EUROPE (2015), State of Europe's Forests 2015. http://www.foresteurope.org/docs/fullsoef2015.pdf, [accessed 12 April, 2017]
- Galiana-Martín, L. and Karlsson, O., 2012. Development of a methodology for the assessment of vulnerability related to wildland fires using a multicriteria evaluation. Geographical Research 50(3), 304-319.
- Ganteaume, A., Camia, A., Jappiot, M., et al., 2013. A review of the main driving factors of forest fire ignition over Europe. Environmental Management, Vol. 51, No 3, pp. 651-662.
- Gasper, J. T., Reeves, A., 2011. Make It Rain? Retrospection and the Attentive Electorate in the Context of Natural Disasters. American Journal of Political Science 55(2), 340-355.
- Giglio, L., Randerson, J. T., van der Werf, G. R., 2013. Analysis of daily, monthly, and annual burned area using the fourth-generation global fire emissions database (GFED4). Journal of Geophysical Research: Biogeosciences 118, 317.
- GOFC-GOLD. Global Observations of Forest and Land Cover Dynamics. http://gofc-fire.umd.edu/, [accessed 12 April, 2017]
- Gonzalez-Olabarria, J.R., Pukkala, T., 2011. Integrating fire risk considerations in landscape-level forest planning. Forest Ecology and Management 261(2), 278-287.

González-Pérez, J. A., Gonzalez-Vila, F. J., Almendros G., Knicker, H., 2004. The effect of fire on soil organic matter — a review.

Environment International 30, 855-870.

Gower, K., Fontaine, J.B., Birnbaum, C., Enright, N.J., 2015. Sequential Disturbance Effects of Hailstorm and Fire on Vegetation in a Mediterranean-Type Ecosystem. Ecosystems 18,1121.

GWIS Global Wildfire Information System. http://www.earthobservations.org/activity.php?id=126, [accessed 12 April, 2017]

- Hajer, M. 2000. The politics of environmental discourse: Ecological modernization and the policy process Clarendon Press, Oxford.
- Hantson, S., Pueyo, S. and Chuvieco, E., 2015. Global fire size distribution is driven by human impact and climate. Global Ecology and Biogeography 24 (1), 77-86.

Hardy, C. C., 2005. Wildland fire hazard and risk: Problems, definitions and context. Forest Ecology and Management211, 73-82.

IFFN 2000. The 1997-98 Air Pollution Episode in Southeast Asia Generated by Vegetation Fires in Indonesia. IFFN 23, 68-71. http:// www.fire.uni-freiburg.de/iffn/country/id/id_32.htm, [accessed 12 April, 2017]

INPE Banco de Dados de Queimadas. https://prodwww-queimadas.dgi.inpe.br/bdqueimadas/, [accessed 12 April, 2017]

- IPCC-SREX, 2012. Managing the Risks of Extreme Events and Disasters to Advance Climate Change Adaptation. A Special Report of Working Groups I and II of the Intergovernmental Panel on Climate Change. In:Field, C. B., Barros, V., Stocker, T.F., Qin, D., Dokken, D.J., Ebi, K.L., Mastrandrea, M.D., Mach, K.J., Plattner, G.-K., Allen, S.K., Tignor, M., Midgley P.M., (eds), Cambridge University Press, Cambridge, and New York, NY.
- IPCC Fifth Assessment, 2014. Climate Change Impacts, Adaptation and Vulnerability: Part B: Regional Aspects: Working Group II Contribution to the IPCC Fifth Assessment Report, Volume 2, Science, Cambridge University Press.
- Jolly, W. M., Cochrane, M. A., Freeborn, P. H., Holden, Z. A., Brown, T. J., Williamson, G. J., Bowman, D. M. J. S., 2015. Climate-induced variations in global wildfire danger from 1979 to 2013. Nature Communications 6, 7537+.
- Khabarov, N., Krasovskii, A., Obersteiner, M., Swart, R., Dosio, A., San-Miguel-Ayanz, J., Durrant, T., Camia, A., Migliavacca, M., 2014. Forest fires and adaptation options in Europe. Regional Environmental Change 16(1), 21-30.

Krawchuck, M. A., Moritz, M. A., 2011. Constraints on global fire activity vary across a resource gradient. Ecology, 92(1), 121-132.

Martínez-Fernández, J., Chuvieco, E., Koutsias, N., 2013. Modelling long-term fire occurrence factors in Spain by accounting for local variations with geographically weighted regression. Natural Hazards and Earth System Sciences 13 (2), 311-327.

- Mavsar R., Japelj, A., Kovac, M., 2013. Trade-offs between fire prevention and provision of ecosystem services in Slovenia, Forest Policy and Economics, 29, 62-69.
- Montiel C, Herrero G. 2010. Overview of policies and practices related to fire ignitions. In: Sande Silva, J., Rego, F., Fernandes, P., Rigolot, E. (eds), Towards Integrated Fire Management-Outcomes of the European Project Fire Paradox. European Forest Institute Research Report, 23, 35-46.
- Montiel, C., Kraus, D. (eds.), 2010. Best Practices of Fire Use Prescribed Burning and Suppression Fire Programmes in Selected Case-study Regions in Europe. European Forest Institut, Research Report 24, Joensuu.
- Montiel, C., Galiana-Martín, L., 2016. Fire scenarios in Spain: a territorial approach to proactive fire management in the context of global change. Forests, 7(11),273.
- Montiel, C., San-Miguel, J., 2009. Policy analysis reveals the need for new approaches. In: Birot, Y. (ed.) Living with wildfires: what Science can tell us, European Forest Institute, Discussion Paper 15, 63-67.
- Moreira, F., Arianoustsou, M., Corona, P., De la Heras, J., 2011. Post-fire management and restoration of Southern European forests, Springer Science & Business Media, Technology & Engineering, Dordrecht.
- Moreira, F., Viedma, O., Arianoutsou, M., Curt, T., Koutsias, N., Rigolot, E., Barbati, A., Corona, P., Vaz, P., Xanthopoulos, G., Mouillot, F., Bilgili, E., 2011. Landscape — wildfire interactions in southern Europe: Implications for landscape management. Journal of Environmental Management 92(10), 2389-2402.
- NASA FIRMS. Fire Information for Resource Management System. https://firms.modaps.eosdis.nasa.gov, [accessed 12 April, 2017]
- O'Brien, G., O'Keefe, Ph., Gadema, Z., Swords, J., 2010. Approaching disaster management through social learning. Disaster Prevention and Management: An International Journal 19(4), 498-508.
- Oliveira, S., Pereira, J. M. C., San-Miguel-Ayanz, J. and Lourenço, L., 2014. Exploring the spatial patterns of fire density in southern Europe using geographically weighted regression, Applied Geography 51, 143-157.
- Pettinari, M. L. and Chuvieco, E., 2016. Generation of a global fuel data set using the Fuel Characteristic Classification System. Biogeosciences, 13(7), pp. 2061-2076.
- Randerson, J.T., van der Werf, G.R., Giglio, L., Collatz, G.J., Kasibhatla, P.S., 2015. Global Fire Emissions Database, Version 4, (GFEDv4). ORNL DAAC, Oak Ridge, Tennessee, USA. http://dx.doi.org/10.3334/ORNLDAAC/1293, [accessed 12 April, 2017]
- Salis, M., Ager, A., Finney, M., Arca, B., Spano, D., 2014. Analyzing spatiotemporal changes in wildfire regime and exposure across a Mediterranean fire-prone area. Natural Hazards 71 (3), 1389-1418.
- Sandahl, L., 2016. Framtida perioder med hög risk för skogsbrand enligt HBV-modellen och RCP-scenarier (Future periods of high risk of forest fires according HBV model and RCP scenarios). MSB.
- Sande Silva, J., Rego, F., Fernandes, P., Rigolot, E. (eds.), 2010. Towards integrated fire management- outcomes of the European Project Fire Paradox. European Forest Institute, Research Report 23, Joensuu. 244.
- San-Miguel-Ayanz, J., 2002. Methodologies for the evaluation of forest fire risk: from long-term (static) to dynamic indices. In: Anfodillo, T. and Carraro, V. (eds.) Forest fires: ecology and control. Univesity degli Studi di Padova, 117-132.
- San-Miguel-Ayanz, J., Carlson, J. D., Alexander, M., Tolhurst, K., Morgan, G., Sneeuwjagt, R., Dudley, M., 2003. Current methods to assess fire danger potential. In: Wildland Fire Danger Estimation and Mapping. Vol. 4 of Series in Remote Sensing, Singapore, World Scientific Publishing Co. Pte. Ltd, 21-61.
- San-Miguel-Ayanz, J., Rodrigues, M., Santos de Oliveira, S., Kemper Pacheco, C., Moreira, F., Duguy, B., and Camia, A., 2012. Land cover change and fire regime in the European Mediterranean region. In: Moreira, F., Arianoustsou, M. Corona, P., de las Heras, J. (eds.) Post-Fire Management and Restoration of Southern European Forests. Volume 24 of Managing Forest Ecosystems, Springer-Verlag, Dordrecht, pp. 21-43.

San-Miguel-Ayanz, J., Moreno, J.M., Camia, A., 2013. Analysis of large fires in European Mediterranean landscapes: Lessons learned

and perspectives. Forest Ecology and Management, 294, 11-22.

- Scott, A.C., Chaloner, W.G., Belcher, C.M., Roos, C.I., 2016. The interaction of fire and mankind. Philosophical Transactions of the Royal Society of London. B: Biological Sciences. 371 (1696), 20160149.
- Parfitt, T. 2010. Moscow death rate doubles as smoke from wildfires shrouds capital. The Guardian https://www.theguardian.com/ world/2010/aug/09/moscow-death-rate-russia-wildfires, [accessed 12 April, 2017]
- UNISDR 2009. Terminology on Disaster Risk Reduction. http://www.unisdr.org/files/7817_UNISDRTerminologyEnglish.pdf, [accessed 12 April, 2017]
- Viegas D. X., Simeoni A., Xanthopoulos G., Rossa C., Ribeiro L.M., Pita L.P, Stipanicev D., Zinoviev, A. Weber R., Dold J., Caballero D., San Miguel J., 2009. Recent Forest Fire Related Accidents in Europe. EUR — Scientific and Technical Research series, Luxembourg, Office for Official Publications of the European Communities, 75.
- Westerling, A. L., Hidalgo, H. G., Cayan, D. R., Swetnam, T. W., 2006. Warming and earlier spring increase western U.S. forest wildfire activity. Science 313 (5789), 940-943.
- Whitlock, C., Larsen, C., 2002. Charcoal as a fire proxy. In: Smol, J. P., Birks, J., Last, W. M., Bradley, R.S., Alverson, K., (eds.) Tracking environmental change using lake sediments: terrestrial, algal, and siliceous indicators, Kluwer Academic Publishers, Dordrecht, 75-97.

3.11 Biological risk: epidemics

- Anema, A., Winokur, C., Bahk, C., et al., 2016. Harnessing the Web to Track the Next Outbreak Innovations in data science and disease surveillance are changing the way we respond to public health threats.
- Anyamba, A., Linthicum, K., Tucker, C., 2001. Climate-disease connections: Rift Valley fever in Kenya. Cadernos de saude publica 17, S133-S140.
- Bausch, D., Towner, J., Dowell, S., Kaducu, F., Lukwiya, M., Sanchez, A., Nichol, S., Ksiazek, T., Rollin, P., 2007. Assessment of the risk of Ebola virus transmission from bodily fluids and fomites. Journal of Infectious Diseases 196(2), S142-S147.
- Bell, B.P., Damon, I.K., Jernigan, D.B., Kenyon, T.A., Nochol, S.T., O'Connor, J.P., Tappero, J.W., 2016. Overview, Control Strategies, and Lessons Learned in the CDC Response to the 2014–2016 Ebola Epidemic. Morbidity and Mortality Weekly Report, 65(Suppl-3),4–11.

Bitar, D., Goubar, A., Desenclos, J.C., 2009. International travels and fever screening during epidemics: a literature review on the effectiveness and potential use of non-contact infrared thermometers. EuroSurveillance 14(6), 19115.

Blattner, W., Gallo, R., Temin, H., 1988. HIV causes AIDS. Science 241(4865), 515-516.

- Booth, C.M., Matukas, L.M., Tomlinson, G.A., Rachlis, A.R., Rose, D.B., Dwosh, H.A., Walmsley, S.L., Mazzulli, T., Avendano, M., Derkach, P., Ephtimios, I.E., 2003. Clinical features and short-term outcomes of 144 patients with SARS in the greater Toronto area. JAMA 289(21), 2801-2809.
- Brownstein J., Freifeld C., Reis B., Mandl, K., 2008. Surveillance Sans Frontieres: Internet-based emerging infectious disease intelligence and the HealthMap project. PLoS Medicine 5(7), e151.
- Campigotto, A., Mubareka, S., 2015. Influenza-associated bacterial pneumonia; managing and controlling infection on two fronts. Expert Review of Anti-Infective Therapy 13(1), 55-68.
- Campos, G., Bandeira, A., Sardi, S., 2015. Zika virus outbreak, Bahia, Brazil. Emerging Infectious Diseases 21(10), 1885.
- Centers for Disease Control and Prevention, 2003. Severe acute respiratory syndrome Taiwan, 2003, Morbidity and Mortality Weekly Report 52, 461–6.
- Centers for Disease Control and Prevention, 2016. 2014 Ebola Outbreak in West Africa Case Counts. http://www.cdc.gov/vhf/ebola/outbreaks/2014-west-africa/case-counts.html, [accessed 12 April, 2017].
- Centers for Disease Control and Prevention, 2016. One Health. https://www.cdc.gov/onehealth , [accessed 12 April, 2017].
- Chan, J., Ng, C., Chan, Y., Mok, T., Lee, S., Chu, S., Law, W., Lee, M., Li, P., 2003. Short term outcome and risk factors for adverse clinical outcomes in adults with severe acute respiratory syndrome (SARS). Thorax, 58(8), 686-689.
- Chinese SARS Molecular Epidemiology Consortium, 2004. Molecular evolution of the SARS coronavirus during the course of the SARS epidemic in China. Science, 303(5664), 1666-1669.
- Christian, M., Poutanen, S., Loutfy, M., Muller, M., Low, D., 2004. Severe acute respiratory syndrome. Clinical Infectious Diseases 38(10), 1420-1427.
- Coates, T., Stall, R., Catania, J., Kegeles, S., 1988. Behavioral factors in the spread of HIV infection. AIDS 2, S239-246.

Coleman, C., Frieman, M., 2014. Coronaviruses: important emerging human pathogens. Journal of Virology 88(10), 5209-5212.

Cox, N., Tamblyn, S., Tam, T., 2003. Influenza pandemic planning. Vaccine 21(16), 1801-1803.

- Daudens-Vaysse, E., Ledrans, M., Gay, N., et al., 2016. Zika emergence in the French Territories of America and description of first confirmed cases of Zika virus infection on Martinique: November 2015 to February 2016. EuroSurveillance 21(28).
- ECDC, 2015. Rapid risk assessment: Zika virus epidemic in the Americas: potential association with microcephaly and Guillain-Barré syndrome. European Centre f. or Disease Prevention and Control http://ecdc.europa.eu/en/publications/Publications/zika-virus-americas-association-with-microcephaly-rapid-risk-assessment.pdf, [accessed 12 April, 2017].
- ECDC, 2016. Rapid risk assessment Zika virus disease epidemic, ninth update, 28 October 2016. European Centre for Disease Prevention and Control. http://ecdc.europa.eu/en/publications/Publications/rapid-risk-assessment-zika-october-2016.pdf, [accessed 12 April, 2017].

Feldmann, H., Geisbert, T., 2011. Ebola haemorrhagic fever. Lancet 377(9768), 849-862.

- Ferguson, N., Cummings, D., Fraser, C., Cajka, J., Cooley, P., Burke, D., 2006. Strategies for mitigating an influenza pandemic. Nature 442(7101), 448-452.
- Fineberg, H., 2014. Pandemic preparedness and response—lessons from the H1N1 influenza of 2009. New England Journal of Medicine 370(14), 1335-1342.
- Floret, N., Viel, J., Mauny, F., et al., 2006. Negligible risk for epidemics after geophysical disasters. Emerging Infectious Diseases 12(4), 543-548.

Freifeld, C., Mandl, K., Reis, B., Brownstein, J.,2008. HealthMap: global infectious disease monitoring through automated classification and visualization of Internet media reports. Journal of the American Medical Informatics Association 15(2), 150-157.

- Gamage, B., Moore, D., Copes, R., Yassi, A., Bryce, E., BC Interdisciplinary Respiratory Protection Study Group, 2005. Protecting healthcare workers from SARS and other respiratory pathogens: a review of the infection control literature. American Journal of Infection Control 33(2), 114-121.
- Gatherer, D. (2014), The 2014 Ebola virus disease outbreak in West Africa. Journal of General Virology 95(8), 1619-1624.
- Girard, M., Tam, J., Assossou, O., Kieny, M., 2010. The 2009 A (H1N1) influenza virus pandemic: A review. Vaccine, 28(31), 4895-4902.
- Gostin, L.O., Lucey, D., Phelan, A., 2014. The Ebola epidemic: a global health emergency. JAMA 312(11), 1095-1096.
- GPEU Global Polio Eradication Initiative, 2013. Polio eradication & endgame strategic plan 2013–2018, World Health Organization, Geneva.
- Granich, R., Gupta, S., Hersh, B., Williams, B., Montaner, J., Young, B., Zuniga, J.M., 2015. Trends in AIDS deaths, new infections and ART coverage in the top 30 countries with the highest AIDS mortality burden 1990–2013. PloS ONE, 10(7), e0131353.
- Guglielmetti, P., Coulombier, D., Thinus, G., et al., 2005. The early warning and response system for communicable diseases in the EU: an overview from 1999 to 2005. Eurosurveillance 11(12), 215-220 http://www.eurosurveillance.org/ViewArticle.aspx?ArticleId=666, [accessed 12 April, 2017].Hartman, A., Towner, J., Nichol, S., 2010. Ebola and marburg hemorrhagic fever. Clinics in Laboratory Medicine, 30(1), 161-177.

Hennessey, M., Fischer, M., Staples, J., 2016. Zika Virus Spreads to New Areas — Region of the Americas, May 2015–January 2016. Morbidity and Mortality Weekly Report 65(3), 55-58.

Henrich, N., Holmes, B., 2011. What the public was saying about the H1N1 vaccine: perceptions and issues discussed in online comments during the 2009 H1N1 pandemic. PloS ONE, 6(4), e18479.Huang, Y., 2004. The SARS epidemic and its aftermath in China: a political perspective. In: Knobler, S., Mahmoud, A., Lemon, S., Mack, A., Sivitz, L., Oberholtzer, K. (eds.), 2004. Learning from SARS: Preparing for the Next Disease Outbreak. Workshop Summary, National Academies Press, Washington, D.C., 116-36.

Heymann, D. L. (Ed.), 2008. Control of Communicable Diseases Manual 19th ed. American Public Health Association, Washington, D.C.

HIV-infected patients: a meta-analysis. Public Health 139, 3-12.

- Ivers, L., Ryan, E., 2006. Infectious diseases of severe weather-related and flood-related natural disasters. Current Opinion in Infectious Diseases 19(5), 408-414.
- Jones, K., Pate, N., Levy, M., Storeygard, A., Balk, D., Gittleman, J., Daszak, P., 2008. Global trends in emerging infectious diseases. Nature 451(7181), 990-993.
- Katz, R., Fischer, J., 2010. The revised international Health Regulations: a framework for global pandemic response. Global Health Governance, 3(2).
- Keller, M., Blench, M., Tolentino, H., Freifeld, C., Mandl, K., Mawudeku, A., Eysenbach, G., Brownstein, J., 2009. Use of unstructured event-based reports for global infectious disease surveillance. Emerging Infectious Diseases 15(5), 689-695.
- Kumar, S., Henrickson, K., 2012. Update on influenza diagnostics: lessons from the novel H1N1 influenza A pandemic. Clinical Microbiology Reviews 25(2), 344-361.
- Last, J., Abramson, J., Freidman, G., 2001. Dictionary of Epidemiology Vol. 141. Oxford University Press, New York, NY.

Le Guenno, B., 1997. Haemorrhagic Fevers and Ecological Perturbations. Viral Zoonoses and Food of Animal Origin, Springer, Vienna, 191-199.

- Lipsitch, M., Riley, S., Cauchemez, S., Ghani, A., Ferguson, N., 2009. Managing and reducing uncertainty in an emerging influenza pandemic. New England Journal of Medicine 361(2), 112-115.
- Macnamara, F., 1954. Zika virus: a report on three cases of human infection during an epidemic of jaundice in Nigeria. Transactions of the Royal Society of Tropical Medicine and Hygiene, 48(2), 139-145.
- Mahajan, A., Sayles, J., Patel, V., Remien, R., Ortiz, D., Szekeres, G., Coates, T., 2008. Stigma in the HIV/AIDS epidemic: a review of the literature and recommendations for the way forward. AIDS 22(2), S67.
- Maurice, J., 2016. The Zika virus public health emergency: 6 months on. Lancet 388(10043), 449.
- McKibbin, W., Lee, J., 2004. Estimating the global economic costs of SARS. In: Learning from SARS: Preparing for the Next Disease Outbreak, Workshop Summary, National Academies Press, Washington, D.C..
- Moon, S., Sridhar, D., Pate, M., Jha, A., Clinton, C., Delaunay, S., Edwin, V., Fallah, M., Fidler, D., Garrett, L., Goosby, E., 2015. Will Ebola change the game? Ten essential reforms before the next pandemic. The report of the Harvard-LSHTM Independent Panel on the Global Response to Ebola. Lancet 386(10009), 2204-2221.
- Moore, S., Mawji, A., Shiell, A., Noseworthy, T., 2007. Public health preparedness: a systems-level approach. Journal of Epidemiology and Community Health 61(4), 282-286.
- Morens, D., Fauci, A., 2007. The 1918 influenza pandemic: insights for the 21st century. Journal of Infectious Diseases 195(7), 1018-1028.

Myint, S., 1995. Human coronavirus infections. In: Siddell, S. G. (ed.), 1995. The Coronaviridae. Springer US, New York, NY 389-401.

- Ngyuen-Van-Tam, J.S., Penttinen, P.M.P., 2016. Preparedness and Response to Pandemics and Other infectious Disease Emergencies. In: Sellwood, C., Wapling, A. (eds.), 2016. Health Emergency Preparedness and Response, CABI, Wallingford, UK.
- Nicoll, A., Brown, C., Karcher, F., Penttinen, P., Hegermann-Lindencrone, M., Villanueva, S., Ciotti, M., Jean-Gilles, L., Rehmet, S., Nguyen-Van-Tam, J.S., 2012. Developing pandemic preparedness in Europe in the 21st century: experience, evolution and next steps. Bulletin of the World Health Organization 90,311-7. www.who.int/bulletin/volumes/90/4/11-097972/en/, [accessed 12 April, 2017].
- Oehler, E., Watrin, L., Larre, P., Leparc-Goffart, I., Lastère, S., Valour, F., Baudouin, L., Mallet, H., Musso, D., Ghawche, F., 2014. Zika virus infection complicated by Guillain-Barré syndrome case report, French Polynesia, December 2013. EuroSurveillance 19(9), 20720.

Oshitani, H., Kamigaki, T., Suzuki, A., 2008. Major issues and challenges of influenza pandemic preparedness in developing coun-

tries. Emerging Infectious Diseases 14(6), 875-80.

- Pan American Health Organization, World Health Organization, 2015. Epidemiological Alert: Increase of microcephaly in the northeast of Brazil. http://www.paho.org/hq/index.php?option=com_docman&task=doc_view&Itemid=270&gid=32285&lang=en, [accessed 12 April, 2017].
- Peiris, J., Chu, C., Cheng, V., Chan, K., Hung, I., Poon, L., Law, K., Tang, B., Hon, T., Chan, C., Chan, K., 2003. Clinical progression and viral load in a community outbreak of coronavirus-associated SARS pneumonia: a prospective study. Lancet 361(9371), 1767-1772.
- Poorolajal, J., Hooshmand, E., Mahjub, H., Esmailnasab, N., Jenabi, E., 2016. Survival rate of AIDS disease and mortality in
- Prieto Rodríguez, M.Á., Cerdá, M., Carles, J., Danet Danet, A., Daponte Codina, A., Mateo Rodríguez, I., Nebot, M., 2012. La visión de la ciudadanía sobre la epidemia de gripe H1N1 2009-2010: Un enfoque cualitativo. Index de Enfermería 21(1-2), 38-42.
- Reddy, P., 2015. An overview of Ebola. An emerging virus. World Journal of Pharmacy and Pharmaceutical Sciences 4(6), 370-376.
- Salathe, M., Bengtsson, L., Bodnar, T.J., Brewer, D.D., Brownstein, J.S., Buckee, C., Campbell, E.M., Cattuto, C., Khandelwal, S., Mabry, P.L., Vespignani, A., 2012. Digital epidemiology. PLoS Computational Biology 8(7), e1002616.
- Seeley, J., Watts, C., Kippax, S., Russell, S., Heise, L., Whiteside, A., 2012. Addressing the structural drivers of HIV: a luxury or necessity for programmes?. Journal of the International AIDS Society, 15(1), p. 17397
- Semenza, J.C., Lindgren, E., Espinosa, L., Svendotter, M., Penttinen, P., Rocklöv, J., 2015. Determinants and Drivers of Infectious Disease Threats in Europe. The European Journal of Public Health 25(3), ckv167-037.
- Semenza, J.C., Sudre, B., Oni, T., Suk, J.E., Giesecke, J., 2013. Linking environmental drivers to infectious diseases: the European environment and epidemiology network. PLoS Neglected Tropical Diseases 7(7), e2323.
- Suk, J., Lyall, C., Tait, J., 2008. Mapping the future dynamics of disease transmission: Risk Analysis in the United Kingdom foresight programme on the detection and identification of infectious diseases. EuroSurveillance, 13, 659-665. http://www.eurosurveillance.org/ViewArticle.aspx?ArticleId=19021, [accessed 12 April, 2017].
- Suk, J.E., Van Cangh, T., Beauté, J., Bartels, C., Tsolova, S., Pharris, A., Ciotti, M., Semenza, J.C., 2014. The interconnected and cross-border nature of risks posed by infectious diseases. Global Health Action 7.
- The United Nations Office for Disaster Risk Reduction, 2015. Sendai Framework for Disaster Risk Reduction 2015-2030. http://www. unisdr.org/we/inform/publications?p=0&type=18, [accessed 12 April, 2017].
- Tsasis, P., Nirupama, N., 2008. Vulnerability and risk perception in the management of HIV/AIDS: Public priorities in a global pandemic. Risk Management and Healthcare Policy 1, 7-14.
- United Nations Department of Economic and Social Affairs/Population Division (UNDESA), 2001. The impact of AIDS. http://www. un.org/esa/population/publications/AIDSimpact/91_CHAP_VIII.pdf, [accessed 12 April, 2017].
- United Nations Programme on HIV/AIDS (UNAIDS), 2016. Global AIDS update 2016. http://www.unaids.org/sites/default/files/media_asset/global-AIDS-update-2016_en.pdf, [accessed 12 April, 2017].
- Wenzel, R., Edmond, M., 2003. Listening to SARS: lessons for infection control. Annals of Internal Medicine 139(7), 592-593.
- WHO, 2005. International Health Regulations (2005). World Health Organization. http://whqlibdoc.who.int/publications/2008/9789241580410_enq.pdf, [accessed 12 April, 2017].
- WHO, 2009. Pandemic H1N1 2009. World Health Organization. http://apps.who.int/iris/bitstream/10665/205605/1/B4399.pdf, [accessed 12 April, 2017].
- WHO, 2014. World Health Organization Statement on the Meeting of the International Health Regulations Emergency Committee Regarding the 2014 Ebola Outbreak in West Africa. http://www.who.int/mediacentre/news/statements/2014/ebola-20140808/ en/, [accessed 12 April, 2017].
- WHO, 2015. World Health Statistics 2015, World Health Organization, Geneva.
- WHO, 2016a. Ebola Situation Report 30 March 2016. World Health Organization. http://apps.who.int/ebola/current-situation/ebola-situation-report-30-march-2016, [accessed 12 April, 2017].
- WHO, 2016b. News Release: Final Trial Results Confirm Ebola Vaccine Provides High Protection Against Disease. World Health Organization http://www.who.int/mediacentre/news/releases/2016/ebola-vaccine-results/en/, [accessed 12 April, 2017].
- WHO, 2016c. Situation Report: Zika Virus Microcephaly, Guillain-Barre Syndrome. World Health Organization. http://apps.who.int/iris/ bitstream/10665/242439/1/zikasitrep-16Jun2016-eng.pdf, [accessed 12 April, 2017].
- WHO, 2016d. Fifth Meeting of the Emergency Committee under the International Health Regulations (2005) Regarding Microcephaly, Other Neurological Disorders and Zika Virus. World Health Organization. http://www.who.int/mediacentre/news/statements/2016/zika-fifth-ec/en/, [accessed 12 April, 2017].
- WHO, 2016e. Psychosocial Support for Pregnant Women and for Families with Microcephaly and Other Neurological Complications in the Context of Zika Virus. World Health Organization http://apps.who.int/iris/bitstream/10665/204492/1/WHO_ZIKV_ MOC_16.6_eng.pdf, [accessed 12 April, 2017].
- WHO, 2016f. Zika Strategic Response Plan, July 2016 December 2017. World Health Organization http://apps.who.int/iris/bitstream/10665/250626/1/WHO-ZIKV-SRF-16.4-eng.pdf?ua=1, [accessed 12 April, 2017].
- WHO, 2016g. HIV/AIDS. World Health Organization http://www.who.int/mediacentre/factsheets/fs360/en/, [accessed 12 April, 2017].
- WHO, 2016h. Progress Report 2016, Prevent HIV, Test and Treat All. World Health Organization http://apps.who.int/iris/bit-stream/10665/251713/1/WHO-HIV-2016.24-eng.pdf?ua=1, [accessed 12 April, 2017].
- World Health Organization, 1980. The global eradication of smallpox: final report of the Global Commission for the Certification of Smallpox Eradication, Geneva, December 1979. http://apps.who.int/iris/bitstream/10665/39253/1/a41438.pdf, [accessed 12 April, 2017].
- World Health Organization, 2016i. Global Health Sector Strategy on HIV 2016-2021. Towards ending AIDS http://apps.who.int/iris/ bitstream/10665/246178/1/WHO-HIV-2016.05-eng.pdf, [accessed 12 April, 2017].
- Yakob, L., Walker, T., 2016. Zika virus outbreak in the Americas: the need for novel mosquito control method Lancet Global Health 4(3), e148-e149.